This is an author produced version of a paper published in Silva Fennica. This paper has been peer-reviewed but may not include the final publisher proof-corrections or pagination.

Citation for the published paper:

Angelstam, P., Andersson, K., Axelsson, R., Elbakidze, M., Jonsson, B-G. & Roberge, J-M. (2011) Protecting forest areas for biodiversity in Sweden 1991-2010 : the policy implementation process and outcomes on the ground. *Silva Fennica*. Volume: 45 Number: 5.

Access to the published version may require journal subscription. Published with permission from: Finnish Society of Forest Science, Finnish Forest Research Institute



Epsilon Open Archive http://epsilon.slu.se

1 Silva Fennica - PRIFOR2010 2 3 Protecting forest areas for biodiversity in Sweden 1991-2010: 4 the policy implementation process and outcomes on the ground 5 6 2011-10-30 7 Per Angelstam (1), Kjell Andersson (1), Robert Axelsson (1), Marine Elbakidze 8 (1), Bengt-Gunnar Jonsson (2), Jean-Michel Roberge (3) 9 10 11 (1) School for Forest Management, Faculty of Forest Sciences, Swedish

- University of Agricultural Sciences (SLU), SE-73921 Skinnskatteberg, Sweden 12
- (2) Department of Natural Science, Engineering and Mathematics, Mid Sweden 13
- 14 University, SE-851 70 Sundsvall, Sweden
- 15 (3) Department of Wildlife, Fish and Environmental Studies, Faculty of Forest
- Sciences, Swedish University of Agricultural Sciences (SLU), SE-90183 Umeå, 16 17 Sweden
- 18
- 19 per.angelstam@slu.se; kjell.andersson@slu.se; robert.axelsson@slu.se;
- 20 marine.elbakidze@slu.se; jean-michel.roberge@slu.se; bengt-
- 21 gunnar.jonsson@miun.se

22		
23	Abstract	3
24	1 Introduction	4
25	2 Methods	
26	2.1 Policy implementation process	
27 28 29 30	2.2 Outcomes on the ground         2.2.1 Protected area development         2.2.2 Analyses of habitat network functionality         2.2.3 Planning processes among forest owner categories	7 7 8
31	3 Results	10
32 33 34 35 36 37	<b>3.1 The policy implementation process in Sweden</b> 3.1.1 Interpretation of policy         3.1.2 Hierarchical conservation planning         3.1.2.1. Regional gap analysis         3.1.2.2 Tactical spatial planning         3.1.2.3 Operational protection	10 11 12 13
38 39 40	<b>3.2 Development of the amount of protected areas in Sweden</b>	15
41	3.3 Case study: Analyses of habitat network functionality	
42	3.4 Case study: Planning processes among forest owners	17
43	4 Discussion	18
44	5. Acknowledgements	
45 46	6. References	23

# 48

47

### 49 Abstract

50

51 Current Swedish forest and environmental policies imply that forests should be 52 managed so that all naturally occurring species are maintained in viable populations. This requires maintenance of functional networks of representative 53 natural forest and cultural woodland habitats. We first review the policy 54 55 implementation process regarding protected areas for biodiversity conservation in 56 Sweden 1991-2010, how ecological knowledge was used to formulate interim short-term and strategic long-term biodiversity conservation goals, and the 57 58 development of a hierarchical spatial planning approach. Second, we present data 59 about the amount of formally protected and voluntarily set aside forest stands, and 60 evaluate how much remains in terms of additional forest protection, conservation 61 management and habitat restoration to achieve forest and environmental policy objectives in the long-term. Third, to demonstrate the need for assessment of the 62 functionality of forest habitat networks a case study in central Sweden was made 63 64 to estimate the functionality of old Scots pine, Norway spruce and deciduous 65 forest habitats, as well as cultural woodland, in different forest regions. Finally, we assess the extent to which operational biodiversity conservation planning 66 processes take place among forest owner categories and responsible government 67 68 agencies. We conclude that Swedish policy pronouncements capture the contemporary knowledge about biodiversity and conservation planning well. 69 However, the existing area of protected and set-aside forests is presently too small 70 71 and with too poor connectivity to satisfy current forest and environmental policy 72 ambitions. To bridge this gap, spatial planning, management and restoration of 73 habitat, as well as collaboration among forest and conservation planners to create 74 and maintain functional habitat networks need to be improved. 75 76 Keywords: forest protection, restoration ecology, forest policy, connectivity, green infrastructure, umbrella species, forest disturbance regimes, participation 77

- 78 and collaboration
- 79

### 81 1 Introduction

82

83 Concerns about species' extinction emerged in Sweden more than a century 84 before (Säve 1877) the term biodiversity appeared (Wilson 1988). Already in 85 1909 the Swedish Parliament passed an act for the establishment of national parks 86 in order to protect the natural environment for the benefit of science and tourism. 87 However, modern forest conservation including area protection to secure habitat 88 for species emerged only in the mid to late 20th century. This can be traced to 89 public reactions against intensive forest management, which commenced after the 90 1948 forest policy that focused on sustained yield forestry. That policy resulted in 91 forest plantation on cultural woodlands, loss of old-growth forest (Rosén 1953), 92 creation of large clear-cuts (Jordbruksdepartementet 1974), and use of herbicides 93 to remove the deciduous component in young forests in the 1970s (Enander 94 2003). 95 96 The State Forests (Domänverket) began setting aside forest areas for conservation, 97 so called Domänreservat, already in 1913, and stipulated nature considerations in 98 managed forests in 1924 (Domänverket 1951, Oldertz 1959). The Nature 99 Conservation Act of 1964 permitted the establishment of nature reserves, and the 100 Swedish Environmental Protection Agency was created in 1967, one of its missions being nature conservation. At the end of the 1980s, an increase in 101 102 protected areas was linked to the information gained from a nation-wide old-103 growth forest inventory conducted between 1978 and 1981 (Naturvårdsverket 104 1982). This inventory was the first systematic effort carried out to improve forest 105 protection for nature conservation purposes. In 1988, county administrative 106 boards, especially in northern Sweden, protected a number of large sub-alpine 107 forests as nature reserves. In the early 1990s there was a substantial area increase 108 in the amount of formally protected areas, mostly due to the conversion of 109 protected state forest company reserves to nature reserves in Norrbotten County in 110 northernmost Sweden (Höjer 2009). 111 112 Simultaneously, a gradual development of nature conservation policy regarding the managed forest landscape took place. In 1979 a section (§21) was added to the 113 114 1948 forestry act with the aim to implement stand-scale nature considerations in

- 115 operational forest management in general. Following its tradition of using advice
- to forest owners and education as its main policy implementation tools, the
- 117 National Board of Forestry arranged several broad educational programmes where
- 118 nature conservation was an important part, and green forest management plans
- 119 with specific focus on maintaining habitat for species appeared (Angelstam 2003,
- 120 Naturvårdsverket and Skogsstyrelsen 2005).
- 121
- 122 From the late 1980s forest conservation was mainly influenced by various
- 123 national and international environmental organizations (e.g., Kortelainen 2010),

124 the emergence of the concepts of sustainable development and sustainability 125 principles (Axelsson et al. in press), and different international agreements and 126 conventions about forests (Angelstam et al. 2004a). This development also led to the introduction of the woodland key habitat (WKH) concept (Nitare and Norén 127 1992, Timonen et al. 2010) for voluntarily set-aside of forests and a corresponding 128 129 nation-wide mapping of WKHs, the introduction of environmentally driven forest 130 certification (FSC and PEFC; e.g., Auld et al. 2008), and substantially increased 131 resources for protection of forest areas with high natural values for conservation purposes. In the early 1990s the first ideas about landscape planning and the use 132 133 of a landscape perspective for forest conservation emerged, encouraging 134 collaboration among forest owners (Angelstam 2003), and the first Swedish 135 nature conservation strategy appeared (Naturvårdsverket 1991). 136 137 Hence, the conservation of biodiversity – i.e. the composition, structure and function of ecosystems (Noss 1990) – became one of the nationally agreed 138 139 objectives of forest management in Sweden (Regeringens proposition 140 1992/93:226, Regeringens proposition 2007/08:108). Since 1993 conservation and 141 production are formally recognized as equal objectives of forest management in 142 Sweden (Bush 2010). In addition to this national policy development, Sweden has 143 adopted several Pan-European (MCPFE 1993, European Landscape Convention 144 2000) and EU policies and directives such as the EU Birds, Habitat and Water 145 Framework Directives (European Commission 1979, 1992, 2000), all of which 146 include different legal obligations for biodiversity conservation in forests. 147 148 Biodiversity conservation involves the establishment, management and restoration 149 of functional habitat networks including protected areas. The term 'green 150 infrastructure' captures this (Regeringens proposition 2008/09: 214). Realising 151 this is an example of a societal process about implementing policies on ecological 152 sustainability. Consequently the topic is inherently interdisciplinary (e.g., 153 Angelstam et al. 2003a, Vucetich and Nelson 2010). While biodiversity 154 conservation has been clearly pronounced in international and national policies, 155 the subsequent implementation process needs to be assessed as to its effectiveness 156 (Lee 1993, Angelstam et al. 2003a). Indeed, evaluating policy and governance 157 processes and management outcomes for biodiversity conservation is a crucial 158 step in the progress toward agreed policy goals. In the case of biodiversity 159 conservation this requires both an evaluation of the policy process, and of the 160 outcomes of this process (Rauschmayer et al. 2009). Evaluation of the policy process involves assessment of what is good or democratic governance (Currie-161 162 Alder 2005, Baker 2006, United Nations 2010), including elements such as more 163 and improved information management and learning, a legitimate process, and the 164 normative aims of transparency and participation. The outcomes of policy 165 processes have two parts (Rauschmayer et al. 2009). Firstly, the outputs in terms 166 of implementation of policy norms and rules to be applied by governors, and 167 pronouncements in terms of strategic performance targets for short-term and longterm goals for the amount of protected areas (e.g., Angelstam and Andersson 168 169 2001), retention of fine-scale nature consideration elements in forestry operations

170 (Vanha-Majamaa and Jalonen 2001), as well as tactical spatial planning and management approaches (Eriksson and Hammer 2006). Secondly, the 171 172 consequences of actual operational implementation of plans on the ground by 173 managers in terms of a sufficiently extensive network of representative habitats, 174 and spatial planning to enhance functionality for species and processes. 175 176 In 1999, a series of national environmental objectives were adopted by the 177 Swedish parliament, including the "Sustainable Forests" objective. One of the interim targets under that objective was to increase the amount of formally 178 179 protected forest by 400,000 ha and the area voluntarily set aside forests by 180 500,000 ha in productive forests below the mountain region before the end of 181 2010 (Regeringens Proposition 1997/98:145, 2000/01:130). In 2006, the Swedish 182 Forest Agency began an in-depth evaluation of the Sustainable Forests objective 183 (Skogsstyrelsen 2007, Statskontoret 2007, Miljömålsrådet 2008). The aims of this 184 assessment were three-fold. First, to review empirical knowledge about 185 conservation biology as a basis for updating the strategic short-term (the interim 186 target) and long-term goals for biodiversity conservation by forest protection, 187 which were formulated in 1997 (SOU (Statens Offentliga Utredningar) 1997a,b). 188 The results did not evoke changed goals. Second, to describe the development of 189 the amount of protected areas in Sweden's managed productive and non-190 productive mountain forests. This evaluation concluded that the environmental 191 quality objective of Sustainable Forests was not met. It was assessed that it would 192 be very difficult to meet the national objective by 2010 even if further action was 193 taken. Third, based on quantitative and qualitative analysis, to assess how much of 194 additional protected areas, nature conservation management, and restoration are 195 needed for biodiversity conservation with different levels of ambition. The result 196 was that to reach the long-term policy goal formulated in SOU (1997a,b), habitat 197 restoration and spatial planning of landscapes and regions were needed. Although 198 summarised in Swedish (Angelstam et al. 2010), this assessment is of general 199 interest for an international audience. A detailed review and discussion of the 200 details of this process and what it may deliver on the ground can be found in 201 Angelstam et al. (2011), also including the policy formulation process itself. 202 203 The aim of this paper is to make an assessment of the chain of events from the 204 first nature conservation strategy (Naturvårdsverket 1991) as well as the 205 formulation of short-term and long-term targets for formal protection and

voluntary set-aside of forests in Sweden (SOU 1997a,b) to the outcomes of the

207 policy implementation process in terms of its outputs and their consequences
 208 (sensu Rauschmayer et al. 2009, but without considering of the policy process

209 itself). This article thus (1) addresses how ecological knowledge was used as part

of the policy process to formulate qualitative and quantitative performance targets

or norms (Lammerts van Buren and Blom 1997), and how policy implementation

was carried out in a hierarchical manner at national, regional and local levels (e.g.,  $C_{12}$ 

Carlsson 2008), describes the consequences in terms of (2) the increased area of
 formally protected and voluntarily set-aside forests in relation to short-term

214 Iormany protected and voluntarity set-aside forests in relation to short-term

215 interim targets. Using a quarter of Sweden as a case study we also attempt to

216	assess (3) the functionality of Sweden's main natural forest and cultural woodland
217	habitats, and (4) the conservation planning process among land managers
218	representing different land owner categories and responsible government units in
219	relation to the policy.
220	
221	
222	2 Methods

223

224

#### 225 2.1 Policy implementation process

226

227 The formulation of a new forest policy in the early 1990s (Regeringens 228 proposition 1992/93:226) triggered a long sequence of activities to translate policy 229 into practice via strategic, tactical and operational steps, and finally, tangible 230 consequences on the ground. To describe the policy implementation process 231 concerning protected areas we reviewed documents and reports, and interviewed 232 eight key staff members within government agencies for forest and conservation 233 at national and regional levels. All interviews were open-ended, qualitative 234 research interviews (Kvale 1996, Kvale and Brinkman 2008). The paper also 235 builds on our own participatory observations of these processes as we collectively 236 have taken part in several of the steps (e.g., see Angelstam and Andersson 2001, 237 Angelstam et al. 2010). 238 239 We divided the process of implementing Swedish biodiversity conservation policy 240 by forest protection into four phases: (1) interpretation of policy content and norms for implementation in planning and practice, and the subsequent 241 242 hierarchical conservation planning process in terms of (2) formulation of long-243 term strategic quantitative targets regarding the amount of protected forest areas 244 in Sweden, (3) development of tactical planning in terms of selecting different 245 types of protected areas, and (4) operational execution of these plans by creating protected areas, including the allocation of funding to acquire forest land for 246 conservation, or to pay compensation to land owners for the limitations in land 247 248 use that follows from area protection.

249

#### 250 2.2 Outcomes on the ground

- 251 2.2.1 Protected area development
- 252

- 253 We compiled data about the amount of protected areas presented in official
- 254 publications from the Swedish Environmental Protection Agency and the Swedish
- 255 Forest Agency, and also requested additional data from these government
- agencies. Data is presented both for the period 1991-97, i.e. before the short-term
- 257 interim target for protected forests was formulated, and for the period of new
- 258 policy implementation 1998-2010.
- 259

#### 260 2.2.2 Analyses of habitat network functionality

261

262

263 We analysed habitat network functionality in south-central Sweden. The study area covered 145,000 km<sup>2</sup> and included all Swedish boreal and hemiboreal 264 ecoregions (Fig. 1). The extent to which the land-cover proportion of formally 265 266 protected and voluntarily set aside forests is functional for given species with 267 particular life history traits (e.g., Angelstam et al. 2004b) depends on the quality and size of constituent habitat patches and their spatial configuration (e.g., 268 269 Lafortezza et al. 2005). Given the existing knowledge about the 270 interconnectedness and functional links for species, habitats and processes in 271 boreal forests (e.g., Korpilahti and Kuuluvainen 2002, Angelstam and 272 Kuuluvainen 2004, Angelstam et al. 2004c), rapid assessment using estimator-273 surrogate data such as habitat types (sensu Margules and Sarkar 2007) is possible. 274 Habitat suitability modelling is such a tool (Scott et al. 2002). This requires (1) digital spatial data of the land covers of interest, (2) knowledge about focal 275 276 species' habitat requirements, and (3) suitable spatial modelling algorithms (Store 277 and Jokimäki 2003). 278 279 We used two land cover data bases for year 2000: the dataset produced by the Swedish University of Agricultural Sciences (Reese et al. 2003), derived using a 280 281 combination of remote sensing of satellite scenes and data from the Swedish 282 National Forest Inventory (kNN-Sweden), and the Land Cover Data (SMD) from 283 the National Land Survey. The SMD originates from the EU CORINE land cover 284 programme (Engberg 2002). 285

286 Historically, habitat networks in a given landscape were maintained by natural 287 and anthropogenic disturbance regimes. Natural disturbance regimes in boreal 288 forest can be divided into three broad types of forest dynamics (e.g., Angelstam 289 and Kuuluvainen 2004). These are (1) gap dynamics where regeneration of shade-290 tolerant trees (e.g., Norway spruce Picea abies, H. Karst.) takes place in small 291 patches (i.e. gaps) created when one or a few trees disappear from the canopy 292 because of mortality, (2) succession dynamics related to large-scale disturbance 293 caused by high intensity fire, wind throw or insect outbreaks, often favouring 294 deciduous trees in early and mid successions, (3) cohort dynamics with partial loss of shade-intolerant trees (e.g., Scots pine Pinus sylvestris, L.) caused by low 295

intensity fires. In addition, biodiversity is linked to cultural landscapes with a
mosaic of forest, wooded grasslands, large trees and agricultural land which are
mainly formed by (often traditional) anthropogenic disturbance regimes (Sjöbeck
1927, Erixon 1960).

300

301 The focal or umbrella species approach (Lambeck 1997) is based on the idea that 302 conservation of specialised and area-demanding species can contribute to the 303 protection of many less demanding co-occurring species (Roberge and Angelstam 2004). Empirical studies have confirmed that this is a useful approach (Roberge et 304 al. 2008, Roberge and Angelstam 2006, 2009; see also Rompré et al. 2010). 305 306 Habitat suitability index models were built for umbrella species in three main 307 steps using raster land cover data and GIS (e.g., Store and Jokimäki 2003). First, 308 the land cover types at the raster pixel level were selected in the digital spatial 309 database to mirror the habitat selection of the focal species. Second, stands which provide sufficient amount of the relevant vegetation type necessary to meet the 310 311 requirements of focal species individuals were identified. Finally, tracts with 312 concentrations of suitable habitat that satisfy species-specific critical thresholds 313 for the occurrence of a local population were identified. Focal species for older 314 Norway spruce dominated forest, deciduous forest, old Scots pine forest, as well 315 as for forest-field edge as a proxy for cultural woodlands, and relevant parameter 316 values for modelling, were selected according to Angelstam et al. (2003b; see 317 Table 1).

- 318
- 319

#### 320 **2.2.3 Planning processes among forest owner categories**

321

322 The operational spatial planning process to implement biodiversity conservation policy on the ground was studied through qualitative interviews that followed 323 Kvale (1996), Kvale and Brinkman (2008) and Ryen (2004). We focused on the 324 325 bottom level of the conservation planning process, operational forest planning, 326 and through this perspective connected to higher levels (Sabatier 1986, Lundqvist 1987). The interview manual focused on planners' understanding, capacity, and 327 328 willingness to act related to landscape ecological planning and collaboration 329 among stakeholders (Lundqvist 1987). The interviews were semi-structured with 330 mainly open-ended questions. Some more general questions were followed by 331 several specific questions to identify the strategy, and capacity for landscape 332 planning. The interviewees were given full freedom to express themselves. The 333 interviews were transcribed and analysed with qualitative methods to ensure that 334 the results should be thoroughly supported in empirical data (Glasser and Strauss 335 1967, Kvale 1996, Ehn and Löfgren 2001, Ryen 2004). 336

All 25 interviewees were responsible for forest or conservation planning and were selected from the following categories: (1) public, state forest, industrial private and non-industrial private forest land owner categories identified using a national

340 341 342 343 344 345 346	GIS database showing the different types of forest land ownership (Wennberg and Höjer 2005); (2) organisations and businesses making forest management plans (e.g., forest owner associations, forest industries and forest consultancy bureaus); (3) municipalities; (4) forest agency districts; (5) county administrative boards, i.e. regional government agencies; (6) other actors mentioned by groups 1-5.
347	3 Results
348	
349	
350	3.1 The policy implementation process in Sweden
351	
352	
353	3.1.1 Interpretation of policy
354	
355 356 357 358 359 360 361 362 363 364 365 366 367 368 369 370 371 372 373 374 375 376	Already in the early 1990s the principle that not only the state was responsible for investment in environmental and nature protection, but also the forest sector itself, was established. Analogous to the polluter pays principle, governance and conservation of natural resources and biological diversity was expected to be a normal part of forestry (Jordbruksutskottets betänkande 1990/91). During the 1990s this was further elaborated in a series of policy documents. In a government bill from 1990, reflecting a strong Swedish and Fennoscandian species-centred tradition, it was stated that plant and animal communities should be conserved in a way that maintains viable populations of all naturally occurring species and under natural conditions (Regeringens proposition 1990/91:90). This was continued with a policy addition aiming to secure the productive capacity of all forest land and to increase the protection for threatened species and different types of habitats (Regeringens proposition 1992/93:226). In accordance with the principle of representation of conservation areas by ecoregions, the nature conservation discussion concerning forest was divided in 1991 between productive forest within and below the mountain forests ( <i>fjällnära skog</i> in Swedish; see SOU 2009:30). Moreover, the natural functions and processes in forest ecosystems should be maintained (Regeringens proposition 1997/98:145). The environmental quality objective Sustainable Forests, and its four interim targets (of which one focused on protected areas), has a strong focus on biodiversity (Regeringens Proposition 1997/98:145, 2000/01:130).

377 To conclude, the Swedish policy pronouncements capture the definitions of 378 biodiversity and conservation well. Science-based biodiversity conservation thus 379 emerged gradually. This is clearly an adaptation to the internationally agreed goals of the Convention of Biological Diversity that was established in the early 380 1990s (CBD 1992). The environmental objective of the Swedish forest and 381 382 environmental policy pronouncements can be interpreted as having three key 383 words and phrases concerning biodiversity conservation. These are "all", 384 "naturally occurring species" and "viable populations". 385 386 Firstly, "all" refers to the interpretation that not only generalist species should be maintained, but also specialized species, which often have high demands on the 387 habitat area and its qualities. Complementing the focus on red-listed species, the 388 umbrella species concept (Lambeck 1997, Roberge and Angelstam 2004) was 389 390 accepted as a concept that determined the kinds of species that could be used to 391 formulate quantitative conservation targets (SOU 1997a). 392 393 Secondly, the term "naturally occurring species" links to the notion of 394 representativeness, namely that networks of protected areas should represent the 395 biological variation in a given region (Austin and Margules 1986, Scott et al. 396 1993). Sweden is a country with several types of natural forests (Nordic Council 397 of... 1983) and cultural woodland regions (Sporrong 1996) with a wide range of 398 habitats holding different species pools, all of which need to be represented when 399 designing green infrastructures for biodiversity conservation, and thus in the 400 formulation of conservation targets.

401

402 Thirdly, the term "viable populations" refers to population ecology in the short 403 term and population genetics in the long term. Viability means that a population 404 should be able to persist for a long time. Species whose individuals are small are 405 likely to require less area than large-sized species to persist in viable populations. 406 However, while the policies and guidelines on biodiversity are reasonably 407 explicit, it is it is not clear at which spatial scales species conservation shall apply: 408 in each municipality, county, natural region, or at the national level? This leaves 409 room for actors with different interests and power to interpret policies differently.

410

411

### 412 **3.1.2 Hierarchical conservation planning**

413

The policy implementation process to conserve biological diversity followed the principle of hierarchical planning with strategic, tactical and operational planning in several steps (e.g., Sundberg and Silversides 1996). The first assessments and plans toward systematic conservation planning were developed in the early 1990s (Naturvårdsverket 1991, 1992). Later a quantitative gap analysis was done for each forest region, thus considering representativeness (SOU 1997a,b). It built on the fact that conserving viable populations requires sufficiently large amount of 421 suitable habitat with adequate quality distributed in the landscape so as to form

422 functional networks (Taylor et al. 1993, 2006). This corresponded to the strategic

423 planning step, which was followed by the development of a system to prioritise

424 areas for protection (Naturvårdsverket and Skogsstyrelsen 2005). Finally, tactical

425 plans based on habitat network functionality criteria were made at the level of

- 426 county administrative boards, followed by operational planning in the form of
- 427 designation of protected areas.
- 428

429

#### 430 3.1.2.1. Regional gap analysis

431

The purpose of a gap analysis is to estimate how much of different habitats remain in different regions compared to the historic potential (Dudley and Parish 2006, Scott et al. 1993, Krever et al. 2009). SOU (1997a,b), summarised by Angelstam and Andersson (2001), took the gap analyses concept one step further by defining also the extent to which there were gaps in the amount of habitat to maintain viable populations of naturally occurring species.

438

439 A short ABC for a quantitative gap analysis (Angelstam and Andersson 2001) 440 includes the following three steps (Table 2). The first is to estimate the historical 441 area of different forest habitats by inventories in a similar region under reference 442 conditions (A). SOU (1997a,b) used the pre-industrial natural forest and cultural 443 woodland as a baseline. By comparing (A) with estimates of the current quantities 444 of various forest types (B), one can get an idea of how representative different 445 habitats are today. Representativeness is simply a measure of the difference 446 between A and B, or the proportion of the original conditions that remains in 447 relation to what species have adapted to. Finally, with knowledge about the 448 proportion out of the area of a particular natural forest environment required for 449 retaining a viable population (C), one can estimate the areas of various 450 representative forest types needed to maintain viable populations of all species. 451 The actual gap analysis is then based on the difference between B and  $A \times C$ , 452 where a negative value indicates a gap in the area of habitat, and thus the need of 453 restoration and even re-creation of habitats. The realization that there are extinction thresholds for how much habitat loss specialized species can withstand 454 455 without losing their viability (e.g., Andrén 1999, Bender et al. 1998, Fahrig 2001, 2002, Angelstam et al. 2004c, Rompré et al. 2010, Angelstam et al. 2011) is 456 central for the understanding of the need for both short and long-term goals to 457 conserve biological diversity. 458 459

460 Focusing on the role of protected areas for forest biodiversity conservation,

- Liljelund et al. (1992) pioneered attempts to formulate area targets for forest
- 462 protection, and Nilsson and Götmark (1992) made analyses of representation of

463 protected areas for different types of land cover. The conclusions were that the 464 area of protected forests needed to increase, and that there was a severe underrepresentation of more productive site types. Realising the need to maintain 465 functional habitat networks, the Swedish Environmental Advisory Council 466 commissioned a study in 1996 on how much of different forest habitat types with 467 high conservation values should be set aside in the short and long term (SOU 468 469 1997b). The 1997 regional gap analysis was based on analyses of 14 different 470 Swedish forest habitats below the mountain forest region, of which 12 represented 471 natural forest types, and two represented cultural woodlands. Based on reviews of 472 extinction and fragmentation thresholds, and species' requirements, a 20% rule of 473 thumb was employed in the Swedish regional gap analysis (SOU 1997a, b, 474 Angelstam et al. 2011). The need for forest protection was divided into long-term 475 and short-term goals (Table 3). 476 477 By incorporating contemporary knowledge about forest ecology, forest history 478 and conservation biology, this study concluded that in the long-term (~50 years), 479 depending on the composition of different forest habitats and forest management practices in different Swedish ecoregions, 8-16% of forest landscapes should 480 481 consist of functional networks of protected forest habitats of various kinds (SOU 482 1997b, Angelstam and Andersson 2001). The analysis thus suggested a substantial increase of protected areas below the mountain forest compared to the 0.8% that 483 484 were protected in 1996. As a consequence, a short-term interim target was 485 formulated by the government, which stated that by the end of 2010 the amount of formally protected and voluntarily set aside forests should increase by 400,000 486 and 500,000 ha, respectively (Regeringens Proposition 1997/98:145, 487 2000/01:130). These 900,000 ha correspond to 4.1 %-units increase in the 488 489 conservation proportion out of all Swedish productive forests. 490

491

#### 492 3.1.2.2 Tactical spatial planning

493

494 After completion of the regional gap analysis, the implementation process 495 proceeded by starting to develop spatial plans to optimise functionality of forest 496 habitat networks at the county level (e.g., Länsstyrelsen Östergötland 2007). The 497 next landmark became the national compilation of high conservation value forests 498 (Wennberg and Höjer 2005), and analysis of the location of core areas for forest 499 protection (Naturvårdsverket and Skogsstyrelsen 2005). In contrast to the regional 500 analysis which distinguished only four broad forest regions, this tactical analysis 501 was spatially explicit, i.e. based on national and spatially explicit inventories of 502 natural forest values, including WKH inventories on private and company-owned 503 land and state forest inventories. The spatial planning strategy pronounced how 504 protected area candidates should be selected for formal protection. Primarily the 505 biological value of the area should be considered, including both the structure and 506 species composition of the forest itself as well as its connectivity (landscape

- 507 context) to other high value natural forests. A second criterion for formal
- 508 protection was whether or not the site satisfied social and cultural interests.
- 509 Finally, the extent to which the protection was practical was considered. The need
- 510 for dialogue with forest land owners was also stressed as an important component.
- 511 In 2006, the County administrative boards and the Swedish Forest Agency
- subsequently formulated regional county level strategies, which included detailed
- 513 spatial analyses.
- 514
- 515
- 516 3.1.2.3 Operational protection
- 517

518 To facilitate the implementation of biodiversity policy, seven counties performed, 519 commissioned by the Government in 2005, a pilot project during two years. The 520 aim was to develop regionally adapted landscape strategies, i.e. working arrangements and planning processes for conservation and sustainable use of 521 522 natural resources from a holistic and cross-cutting perspective at a local landscape 523 level (Ihse and Oostra 2009). The seven pilot areas ranged from the mountains to regular managed forests in urban and rural areas. The areas also represented 524 525 different phases in the development of collaboration, from recently initiated local cooperation to well developed collaboration based on ecological knowledge on 526 527 biological diversity and committed players. As a result a handbook was produced 528 (Naturvårdsverket 2010a). Similarly, the Swedish Forest Agency summarised its 529 experiences (Jonegård 2009).

530

531 In the first evaluation of the implementation of the 900,000 ha area interim target 532 for forest protection (Regeringens Proposition 2004/05:150) the government 533 deemed that it would be difficult to reach it by the end of 2010, but also that this 534 interim target should not be changed. Also Miljömålsrådet (2007) stressed the 535 need for intensified activities to reach the area target. In line with this, Statskontoret (2007) proposed that the government-owned Sveaskog Co. should 536 537 offer compensation areas for an estimated 60,000 ha of productive forestland with 538 identified conservation values on land belonging to industrial forest owners. 539 During 2008 the Swedish Environmental Protection Agency and Sveaskog Co. agreed that about 70,000 ha of Sveaskog holdings, most of which was already set 540 541 aside as voluntary protection, should be set aside as nature reserves without 542 economic compensation to the company. Later, pressure to speed up the area 543 protection process prior to the parliament elections in autumn 2010 forced some county administrative boards to primarily establish protected areas on forest 544 company land to reach the interim area target. The reason was that this was a 545 546 much easier and faster solution than negotiating with a large number of non-547 industrial private forest owners. These two processes implied that county administrative boards had to abandon their spatial planning of protected areas. 548

549 They exemplify how economical and political circumstances may overthrow a

550 well elaborated planning process.

- 551
- 552

### **3.2 Development of the amount of protected areas in Sweden**

554

555 There are five kinds of formally protected and voluntary set aside areas in Sweden 556 (Table 4). They can be divided into areas formally protected by law (national 557 parks, nature reserves, biotope protection areas and conservation agreements), and 558 voluntarily protected areas.

559

560

#### 561 **3.2.1 Productive lowland forests**

562

According to the first systematic review of formally protected areas

564 (Naturvårdsverket 1992), about 0.5% of the productive forests below the

565 mountain forest region was formally protected in 1991. By 1997, 0.8% (174,000

ha) of the productive forest was formally protected (SOU 1997b). It was further

estimated that about 4% of productive forests had high conservation value. From

1999 to 2006, almost 150,000 ha of forests were converted from industrial
forestry to biodiversity conservation areas, including about 116,000 ha as nature

509 Totestry to biodiversity conservation areas, including about 110,000 ha as nature

reserves, 13,000 ha of habitat protection areas and 18,000 ha of conservation
agreements (Statskontoret 2007). During the period 1999-2006 the average size of

572 created nature reserves was 215 ha, ranging from 75 ha in Blekinge County in the

573 south to 842 ha in Norrbotten County in the north (Statskontoret 2007). By the 574 end of 2008, the forest protection figures had increased to 206,500 ha nature

reserves, 16,500 ha habitat protection areas and 21,500 ha of conservation

agreements (Prop. 2008/09:214 page 42). In other words 61% of the interim target
for formal protection in the short-term had been reached 2 years before the 2010

deadline. To speed up the process of reaching the interim target, the government reserved in 2010 up to 100,000 ha productive forest land from Sveaskog Co. to be transferred to the state for use as a pool for forest land replacement when creating protected areas on private land (Regeringens proposition 2009/10:169). However,

the work to formally delineate and designate the areas as protected still remained
to be done. By the end of 2010, 80% of the interim target for formal forest
protection had been reached (Fig. 2).

585

586 The figures on voluntarily protected areas are less precise than the formally

587 protected areas. Voluntary set-aside of forest began in the early 1990s. By 1998

the area of voluntarily protected forests with conservation values was estimated at

589 230,000 ha below the mountain forest region (Skogsstyrelsen 1998a, b). Ten years

590later, in 2008, the Swedish Forest Agency (Skogsstyrelsen 2008:6) reported that

about 936,000 ha was voluntarily set-aside for conservation below the mountain

592 forest region. Skogsstyrelsen (2008:7) estimated that 72-80% (i.e. 674-749,000

ha) of the voluntary set-asides actually had significant nature conservation values.

594 The numerical interim target of 500,000 ha voluntarily set aside forest was thus

probably reached by the end of 2010. Presently the plan is that after 2010 the total

area of voluntarily set aside forest will not increase anymore, but a continued

exchange of forest areas with low conservation values for areas with higherconservation value is expected.

599

All in all, from 1997 to 2006 the proportion of formally protected productive

601 forests below the mountain forests increased from 0.8% to 1.4%, and the 602 voluntary set-asides increased from about 1.4% to about 3.2%. The total area of

formally protected and voluntarily set aside areas outside mountain forests thus

rose from 2.2% in 1997 to 4.6% in 2006. By the end of 2010, these figures had

increased to 2.6% and 3.3%, respectively, i.e. in total 5.9%. The increase in

formal protection and voluntary set-asides for the period 1991-2010 is

607 summarised in Fig. 3.

608

609

#### 610 **3.2.2 Mountain forests**

611

612 The forests along the Scandinavian mountain range have been treated as a special 613 case during the policy process. This mountain forest region covers 3 million ha of which 1.5 million ha count as productive (SOU 2009:30) and is dominated by 614 615 stands with low standing volume. It represents one of the last large areas with 616 natural and semi-natural forests left in the European Union. According to Naturvårdsverket (1992), 265,000 ha were in Domänreservat (i.e. state forest 617 company protected areas), and additionally 325,000 ha were in nature reserves 618 and national parks, thus amounting to 590,000 ha (38%) with formal protection. 619 620 According to SOU (1997b) and Naturvårdsverket (1997) a total of about 660,000 ha (~43%) of the mountain forests were formally protected in 1997. At present 621 622 106,000 ha of mountain pine forest, 511,000 ha mountain mixed coniferous and 623 32,000 of mountain spruce forest or in total ~42% is protected (SCB 2009). 624 Skogsstyrelsen (2008:6) reported that in addition about 197,000 (13%) ha was 625 voluntarily set-aside in the mountain forest region. However, knowledge of the 626 existing conservation values was poorer in the mountain forest, but in general 627 both the conservation value and size of set-aside stands were larger than in other forest regions. Summarising, 55-56% of the mountain forest region's productive 628 629 forest is currently formally protected or voluntary set-aside for conservation 630 purposes.

631

#### 633 **3.3 Case study: Analyses of habitat network functionality**

634

635 On average 15% of the pixels belonging the four different forest habitats formed functional habitat networks that satisfied the requirements of the selected umbrella 636 637 species (Fig. 4). However, there were significant regional differences among the 638 four forest habitats in the different boreal ecoregions (Fig. 4). In general, the functionality of old spruce forest was highest (15-42%) among the four forest 639 types, especially in the mid and south boreal ecoregion. The proportion of 640 functional old pine forest was highest (42%) in the north boreal ecoregion and 641 considerably lower (5-14%) in the three other ecoregions. Regarding old 642 643 deciduous forests, the highest percentage of functional networks occurred in the hemiboreal forest ecoregion (21%), where it was two to four times as high as in 644 645 the other ecoregions. Hence, in general, habitat network functionality for 646 coniferous forests was better than for deciduous forests. Finally, the functionality of forest-field edge habitat was generally very low (0-11%). Overall, only a small 647 648 proportion of the four forest habitats of high conservation value were functional 649 for demanding focal species. 650

651

#### **3.4 Case study: Planning processes among forest owners**

653

The Swedish model for biodiversity conservation is built on a shared

responsibility among landowners, the forest industry and the government. Another

backbone is the principle of each sector's responsibility for the environment, with

657 focus on the activities within each sector (see Regeringens proposition

658 1990/91:90). However, according to the interviews made with 25 forest and

659 conservation planners in the same study area as used for spatial modelling, we

660 could not trace this shared responsibility at the landscape or regional level. In

addition, no single stakeholder claimed they shouldered a "full territorial"

662 responsibility for conservation planning in an area except their own forest. The

663 Swedish Forest Agency claimed responsibility for biodiversity conservation in 664 forests. However, their work was focused mainly on identification of red-listed

665 species and to some extent specific habitats, and they did not perform advanced

666 spatial analyses. The county administrations claimed a responsibility for protected

667 areas in the county. Their work was also mainly connected to red-listed species, as

668 well as habitat protection. Based on national level strategies, each county

administration developed a county level strategy as a base for formal forest

670 protection. However, neither the county administrative boards nor the forest

agency provided any support to spatial planning for forest planners on the ground.

672

673 Foresters stated that they experienced the forest policy from the early 1990s -

674 which equalled ecological and economical objectives - as a shock but

subsequently an understanding and acceptance for the equalled objectives have

676 developed. Collaboration among conservation planners and stakeholders concerned mainly identification of red-listed species and to a lesser degree 677 678 identification of specific habitats, but not habitat requirements for umbrella 679 species, or any other species in a quantitative manner. None of the interviewed organisations expressed knowledge about how much habitat different species 680 required or about the long term success of their conservation efforts. Sveaskog 681 682 Co. had experience and knowledge in landscape ecological planning to create 683 functional habitat networks in landscapes and ecoregions on their own land using 684 their Ekopark concept (Angelstam and Bergman 2004). There was, however, no 685 general collaboration that aimed at spatial planning of functional habitat networks 686 in areas spanning multiple owner categories. Other large industrial forest owners 687 used landscape scale planning to some extent on their own land, but rarely collaborated with neighbours in this work. Participation or involvement of 688 689 stakeholders in conservation was limited to information with the aim to avoid conflicts. This was mainly done in areas close to cities, used for recreation and 690 691 close to where people lived and were the view could be affected by final fellings. 692 The interviews showed that there were no efforts to involve the public in 693 collaborative learning processes, to develop socially robust solutions for 694 conservation or to develop a common knowledge base among different 695 stakeholder groups. No conservation planner used an analytic approach to map all relevant stakeholders for consultations. Instead stakeholders were invited via 696 697 newspaper ads, bills on information boards and invitations to people living in the 698 affected areas.

### 699

700

#### 701

## 4 Discussion

702

703 The conclusions regarding the need for protected areas in the long term made in 704 Sweden in the late 1990s were a consequence of Swedish and international 705 policies and targets, which were combined with results from scientific research about forest ecology and conservation biology. This means that society has taken 706 707 a clear value-based stand in favour of evidence-based science regarding 708 biodiversity conservation, which then allows for the use of knowledge about how 709 much habitat species need in the policy implementation process (see Wilhere 710 2008). Following an evidence-based regional quantitative gap analysis that focused on the amount of habitat in each ecoregion, there was a straight chain of 711 decisions from the short-term interim target for protected areas decided by the 712 713 parliament, a government decision, strategies by governmental agencies, and to 714 the regional administrations' tactical planning to mitigate habitat fragmentation 715 through spatial planning, as well as operational planning for designation, 716 management and restoration of formally protected forests. Additionally, forest 717 owners voluntarily set aside stands. In order to promote efficient conservation results on the ground, it is important that these three levels are interconnected and 718

that the data and analytical results of landscape planning reach the operative level

in a usable format (e.g., Borgström et al. 2006). Tear et al. (2005) proposed five

721 principles for setting conservation objectives: (1) state clear goals, (2) define

measurable objectives, (3) separate science-based knowledge from the feasibility

to apply it, (4) follow scientific method and (5) anticipate change. Our review of

the process to implement the biodiversity conservation policy in Sweden shows

- that it was indeed consistent with these five principles.
- 726

727 Following policy statements to maintain viable populations of all naturally 728 occurring forest species, ecologically and biologically founded strategic 729 quantitative long-term forest protection targets were formulated based on a 730 quantitative gap analysis for the country's main ecoregions (Table 3). The target 731 group for the gap analysis was policy makers and strategic planners. The difference between the long term policy goal for protected areas based on the 732 quantitative gap analysis regarding forests below the mountain forest region (on 733 734 average 10% across all ecoregions) on the one hand, and what was protected in 1997 (approximately 0.8%) on the other, was very large. Hence, it was evident 735 736 that the gap in the amount of protected areas needed to be filled by additional area 737 protection including existing non-protected forests with high conservation value, 738 which were estimated to about 5%. This corresponds to the short-term interim 739 target of 900,000 ha for forest protection 1998-2010 (Regeringens Proposition 740 1997/98:145, 2000/01:130), and a long-term restoration target of an additional 741 4%, thus totally about 10%.

742

743 By the end of 2010 the short-term target (400,000 ha) for formal protection below 744 the mountain region was reached to 80%, and the voluntary set-aside target 745 (500,000 ha) was estimated to be reached, albeit with poorly known quality. To 746 fill the gap for formal protection (80,000 ha), a pool of Sveaskog Co. land (100,000 ha) was made available. However, the economic value of this forest was 747 748 estimated to be lower than average, and it is thus uncertain if it is sufficient to 749 purchase the 80,000 ha missing to reach the short-term interim target. To 750 conclude, while the political will might be there and the support provided by the 751 Sveaskog was very important, the interim area target was not fully reached. 752 Additionally, there are at least three caveats as to reaching the policy target in 753 terms of maintenance of viable populations of all naturally occurring species in 754 the long term.

755

Firstly, judging from estimates of the area of high conservation value forests,

there is not much forest left with high conservation value below the limit of

mountain forest to set aside for biodiversity conservation in addition to the 5.9% formally protocted and valuaterily act aside forests as of the and of 2010

formally protected and voluntarily set aside forests as of the end of 2010.According to the estimates made in the 1997 gap analysis there was, below the

761 mountain forest, about 3.2% unprotected productive forest with high conservation

value. Additionally there was 0.8% already protected forest, and an estimated

763 0.9% was voluntarily set-aside. This makes a total of 4.9%. The difference of 1

764 percent unit suggests that also forests without high conservation value have also

765 been set aside. Compared with the long-term estimated goal of 10% (Figure 3), 766 the conclusion is that to realize the forest and environmental policy intentions. 767 there is a need to restore additional habitats through various forms of nature conservation management, restoration and re-creation (Angelstam and Andersson 768 769 2001; see Table 3). In addition there is a growing need of management and forest restoration also within already protected areas, a need that will increase as forests 770 771 with a lower initial habitat quality will be set aside in the future to meet the long 772 term protection targets. This denotes a shift in the view of management of protected forests, and has caused considerable debate (Naturvårdsverket 2010b), 773 774 but is consistent with the international discussion on landscape restoration 775 (Mansourian et al. 2005).

776

777 Secondly, it is unclear how much of different forest biodiversity qualities the formally protected and voluntary set-aside areas actually provide. Habitat quality 778 today, location relative to core areas of connectivity, and long term maintenance 779 780 of the quality by renewal of habitats are three factors. In addition it is unclear to 781 what extent the formally protected and voluntarily set aside areas are 782 representative in terms of forest types; some types are likely overrepresented and 783 others not fully covered (Nilsson and Götmark 1992). Research clearly indicates 784 that, among other things due to small population sizes, edge effects and historical impact of forestry the formally protected and voluntary set-aside forests may not 785 786 provide habitat that support viable populations in the long term. This applies 787 specifically to the voluntary set-asides (Aune et al. 2005, Jönsson and Jonsson 2007, Hottola, 2009, Hottola and Siitonen 2008). It is also in many cases unclear 788 789 for how long the commitment of voluntary set-asides will last (see Table 4). There 790 is in other words, a great need for a deeper evaluation of the quality of and 791 formally protected and voluntary set-aside areas as well as the extent to which the 792 form functional habitat networks (Elbakidze et al. 2011).

793

794 Thirdly, one must assess the functionality of areas of different forest environments 795 as habitat networks at the landscape and regional levels; in other words the spatial 796 distribution and configuration of all these areas. The 5.9 % of Sweden's formally 797 protected and voluntary set aside forest areas outside of mountain forests (as of 798 2010) form a sparse archipelago of often isolated habitat islands. The habitat 799 network functionality for conservation of viable populations, given that 800 constituent patches have high conservation value, need to be assessed with respect to (1) habitat islands' (i.e. patch) size, (2) how close together habitat patches of 801 the same forest type are located, and (3) the characteristics of the surrounding 802 803 landscape matrix. There is thus a need to understand the trade-off between 804 establishing new protected forests area that need restoration and what can be achieved by increased nature conservation in the managed matrix (Craig and 805 806 Mitchell 2000, Lindenmayer and Franklin 2002). On the other hand, there is a 807 growing interest in intensified forestry to increased wood and bioenergy yields (Larsson et al. 2010). On the basis of the information provided for the State of 808 Europe's Forests 2011, four major challenges for the sustainable forest 809 810 management of Europe's forests have been identified (Forest Europe 2011) as

being climate change, wood for energy, conservation of forest biodiversity and
green economy. This implies major challenges in identifying the viable options

- 813 for biodiversity conservation and critical ecological analysis of these options.
- 814

815 Thus, effectiveness in policy implementation as percent of a region and hectares in an area is one thing, while functionality in terms of providing habitat for viable 816 817 populations is quite another (Carwardine et al. 2009). The case study exploring 818 the functionality of four different networks of critically important forest habitats 819 (old spruce, old deciduous, old pine and forest-field edge) reported here 820 unfortunately shows that the functionality of habitat networks is not favourable. 821 Additionally, the reported levels of functionality may still be overestimates. The 822 forest data based on remote sensing used to describe habitat is thematically coarse 823 and spatially uncertain especially at the finer scale (Reese et al. 2003, Manton et 824 al. 2005). While for coarse habitat categories (e.g., managed forest age classes) and at larger spatial scales these data are quite reliable (e.g., Bach et al. 2006), 825 826 they may overestimate the habitat quality and connectivity for more specialized 827 organisms (e.g., species linked to old-growth forest).

828

829 Additionally, our interviews consistently showed that forest owners and planners 830 did not plan for forest biodiversity conservation spatially across ownership borders with the aim to improve connectivity. It can also be noted that despite the 831 832 fact that there are many different land owners in Sweden, there are few forest and 833 conservation planners. Nevertheless, results from interviews with forest and 834 conservation planners showed that they had positive attitudes to the conservation 835 of biological diversity, but very limited knowledge and capacity to act effectively. This is consistent with studies of biodiversity conservation planning made using 836 837 the same framework in another case study (Blicharska et al. 2011). There is thus 838 opportunity to develop the shared responsibility that conservation is supposed to 839 be built on according to Swedish policy. More or less all forest planners and some 840 conservation planners were also skilled users of Geographical Information 841 Systems. This means that tactical spatially explicit plans, adapted to the local 842 context, such as land owners, forest type and site type could provide useful 843 information, and potentially be integrated in forest and conservation planning 844 processes. However, this requires a collaborative learning process among 845 stakeholders to assure acceptable and socially robust solutions. An important task 846 for a collaborative learning process is thus to improve the understanding of 847 different stakeholders' opportunities, and the content of forest and conservation 848 policies. 849

Long term biodiversity conservation requires a combination of maintaining
 existing conservation values, conservation management, restoration and re-

852 creation of different forest habitats that all need to form sufficiently large and

853 functionally connected networks that represent different ecoregions. This is in line

with the programme of work on protected areas established by the Convention of

Biological Diversity (CBD 2004). The international target for protected areas by

856 2020 was recently agreed on as 17% of all terrestrial habitats, with a clear

857 reference to ecological representativity (i.e. the CoP 10 decisions, Nagoya 2010 858 (CBD 2010)). Conserving biological diversity spans a range of ambitions from 859 presence of species in the short term, maintaining viable populations of all indigenous species in the long term to ecological integrity, and to social-860 ecological resilience (Angelstam et al. 2004d, Svancara et al. 2005). During the 861 past 20 years in Sweden the focus has been to conserve species in the short term 862 863 through the provision of small patches of protected forest areas, voluntary or 864 formally. The long term goal to preserve all naturally occurring species in viable 865 populations, according to Swedish forest and environmental policies is a much 866 higher level of ambition (Angelstam et al. 2011). EU-level policies pronounce 867 even higher levels of ambition such as ecological integrity and resilience (e.g., European Commission 2000, 2010, Kettunen et al. 2007). Increasing ambition 868 869 levels of biodiversity conservation require increased amounts of habitat (Svancara 870 et al. 2005, Angelstam et al. 2011). We agree with Rompré's et al. (2010) conclusion that management approaches that combines thresholds to maintain 871 872 managed landscapes within their limits of natural variability is a promising 873 avenue. 874 875 To conclude, the existing areas of high conservation value forests in Sweden are 876 presently too small and too fragmented in relation to the current forest and 877 environmental policy ambitions. Bridging this gap requires continued protection, 878 management and restoration to create representative and functional habitat

networks. This calls for the establishment of neutral fora and platforms for
collaboration and partnership development to improve integration among different
actors. The term 'integrated landscape approach' captures this (World Forestry
Congress 2009).

883 884

# 885

## 5. Acknowledgements

886

This work was funded by grants from the Swedish Research Council for

888 Environment, Agricultural Sciences and Spatial Planning (FORMAS) to Per

889 Angelstam. We thank Michael Andersson, Johan Bodegård, Erik Ederlöf, Erik

890 Hellberg, Olle Höjer, Hans Ljungkvist, Rolf Löfgren, Jan Terstad and Erik

891 Sollander for important insights into Swedish biodiversity conservation planning,

and the interviewees for their time.

893

# 6. References

<ul> <li>Andrén, H. 1999. Habitat fragmentation, the random sample hypothesis and critical thresholds. Oikos 84(2): 306-308.</li> <li>Angelstem, P. 2003. Forest biodiversity management, the Swedich model. J.</li> </ul>	n.
	n.
200 Angolstom D 2002 Egrapt high investigation management the Suradish model I	n.
899 Angelstam, P. 2003. Forest biodiversity management - the Swedish model. I	
900 Lindenmayer, D. B., Franklin, J.F. (eds.) Towards forest sustainability, C	SIRO
901 Publishing, Canberra, and Island Press, Washington, pp. 143-166.	
902 - 2004. Habitat thresholds and effects of forest landscape change on the	
903 distribution and abundance of black grouse and capercaillie. Ecological	
904 Bulletins 51: 173-187.	
905 - & Andersson, L. 2001. Estimates of the needs for forest reserves in Sweden	1.
906 Scandinavian Journal of Forest Research Supplement No. 3: 38-51.	
907 -, Axelsson, R., Bush, T., Elbakidze, M. & Jönsson, I. 2012. Green infrastruct	tures
908 for forest biodiversity conservation in Sweden: policy creation, implement	
909 process, consequences and prospects. Studia Forestalia Suecica, monogra	
910 220.	
911 - & Bergman, P. 2004. Assessing actual landscapes for the maintenance of fo	orest
912 biodiversity – a pilot study using forest management data. Ecological Bul	
913 51: 413-425.	
914 -, Boutin, S., Schmiegelow, F., Villard, MA., Drapeau, P., Host, G., Innes,	J.,
915 Isachenko, G., Kuuluvainen, M., Mönkkönen, M., Niemelä, J., Niemi, G.,	
916 Roberge, JM., Spence, J. & Stone, D. 2004d. Targets for boreal forest	
917 biodiversity conservation – a rationale for macroecological research and	
918 adaptive management. Ecological Bulletins 51: 487-509.	
919 -, Dönz-Breuss, M. & Roberge, JM. (eds) 2004c. Targets and tools for the	
920 maintenance of forest biodiversity. Ecological Bulletins 51: 1-510.	
921 -, Jonsson, BG., Törnblom, J., Andersson, K., Axelsson, R. & Roberge, JI	M.
922 2010. Landskapsansats för bevarande av skoglig biologisk mångfald: - en	
923 uppföljning av 1997 års regionala bristanalys, och om behovet av samver	
924 mellan aktörer. Rapport 4. Skogsstyrelsen.	
925 - & Kuuluvainen, T. 2004. Boreal forest disturbance regimes, successional	
926 dynamics and landscape structures – a European perspective. Ecological	
927 Bulletins 51: 117-136.	
928 -, Mikusinski, G., Rönnbäck, BI., Östman, A., Lazdinis, M., Roberge, JM	
929 Arnberg, W. & Olsson, J. 2003a. Two-dimensional gap analysis: a tool fo	
930 efficient conservation planning and biodiversity policy implementation. A	
931 32(8): 527-534.	
932 -, Mikusinski, G., Eriksson, J.A., Jaxgård, P., Kellner, O., Koffman, A, Rann	ebv.
<ul> <li>B., Roberge, JM., Rosengren, M., Rönnbäck, BI., Rystedt, S. &amp; Seiber</li> </ul>	
934 2003b. Gap analysis and planning of habitat networks for the maintenance	
935 boreal forest biodiversity in Sweden - a technical report from the RESE ca	
936 study in the counties Dalarna and Gävleborg. Länsstyrelserna i Dalarna o	
937 Gävleborg, rapport 26 and 12.	

938	-, Persson, R. & Schlaepfer, R. 2004a. The sustainable forest management vision
939	and biodiversity – barriers and bridges for implementation in actual landscapes.
940	Ecological Bulletins 51: 29-49.
941	-, Roberge, JM., Lõhmus, A., Bergmanis, M., Brazaitis, G., Dönz-Breuss, M.,
942	Edenius, L., Kosinski, Z., Kurlavicius, P., Lārmanis, V., Lūkins, M.,
943	Mikusinski, G., Račinskis, E., Strazds, M. & Tryjanowski, P. 2004b. Habitat
944	modelling as a tool for landscape-scale conservation – a review of parameters
945	for focal forest birds. Ecological Bulletins 51: 427-453.
946	Auld, G., Gulbrandsen, L.& McDermott, C. 2008. Certification schemes and the
947	impacts of forests and forestry. Annu. Rev. Env. Resour. 33, 9.1 – 9.25.
948	Aune, K., Jonsson. BG. & Moen, J. 2005. Isolation and edge effects among
949	woodland key habitats in Sweden: making fragmentation into forest policy?
950	Biological Conservation 124:89-95.
951	Austin, M.P. & Margules, C.R. 1986. Assessing representativeness. In: M.B.
952	Usher, Editor, Wildlife conservation evaluation, Chapman & Hall, London, pp.
953	45–67.
954	Axelsson, R., Angelstam, P., Elbakidze, M., Stryamets, N., Johansson, KE. In
955	press. Sustainable development and sustainability: Landscape approach as a
956	practical interpretation of principles and implementation concepts. Journal of
957	Landscape Ecology.
958	Bach, M., Breuer, L., Frede, H.G., Huisman, J.A., Otte, A. & Waldhardt, R. 2006.
959	Accuracy and congruency of three different digital land-use maps. Landscape
960	and Urban Planning, 78(4): 289-299.
961	Baker, S. 2006. Sustainable development. Routledge, London and New York. 245
962	pp.
963	Bender, D. J., Contreras, T. A. & Fahrig, L. 1998. Habitat loss and population
964	decline: a meta-analysis of the patch size effect. Ecology 79(2): 517-533.
965	Blicharska, M., Angelstam, P., Antonson. H., Elbakidze, M. & Axelsson, R. 2011.
966	Road, forestry and regional planners' work for biodiversity conservation and
967	public participation: a case study in Poland's hotspot regions. Journal of
968	Environmental Planning and Management, 1-13, iFirst article.
969	Borgström, S. T., Elmqvist, T., Angelstam, P. & Alfsen-Norodom, C. 2006. Scale
970	mismatches in management of urban landscapes. Ecology and Society 11 (2):
971	16. [online] URL: <u>http://www.ecologyandsociety.org/vol11/iss2/art16/</u>
972	Bush, T. 2010. Biodiversity and sectoral responsibility in the development of
973	Swedish forestry policy, 1988-1993. Scandinavian Journal of History
974	35(4):471-498.
975	Bütler, R., Angelstam, P., Ekelund, P. & Schlaepfer, R. 2004. Dead wood
976	threshold values for the three-toed woodpecker in boreal and sub-Alpine forest.
977	- Biological Conservation 119: 305-318.
978	-, Angelstam, P. & Schlaepfer, R. 2004. Quantitative snag targets for the three-
979	toed woodpecker Picoides tridactylus. Ecological Bulletins 51: 219-232.
980	Carlsson, L. 2008. Omstridd natur i teori och praktik. In: Sandström, C., Hovik, S.

981 & Falleth, E.I. 2008. Omstridd natur. Boréa bokförlag, Umeå, pp. 33-59.

982 Carwardine, J., Klein, C.J., Wilson, K.A., Pressey, R.L. & Possingham, H.P. 983 2009. Hitting the target and missing the point: target-based conservation 984 planning in context. Conservation Letters 2(1): 4-11. 985 CBD. 1992. The Convention on Biological Diversity. United Nations, 986 - 2004. Programme of work on protected areas. Available at http://www.cbd.int/programmes/pa/pow-goals-alone.pdf. 987 988 - 2010. Updating and revision of the strategic plan for the post-2010 period. 989 Target 11. COP decision X/4.2. 990 Craig, J.L., Mitchell, N.D. & Saunders, D.A. (eds.) 2000. Nature Conservation 5. 991 Nature conservation in production environments: managing the matrix. Surrey 992 Beatty, Chipping Norton. 993 Currie-Alder, B. 2005. Unpacking participatory natural resource management: a 994 conceptual framework to distinguish democratic governance from resource 995 capture. Environments 33(2):1-16. 996 Domänverket. 1951. Naturvård å statens skogar. Stockholm. 997 Dudley, N. & Parish, J. 2006. Closing the gap. Creating ecologically 998 representative protected area systems: a guide to conducting the gap assessments of protected area systems for the convention on biological 999 1000 diversity. Technical Series no. 24. Secretariat of the Convention on Biological 1001 Diversity, Montreal, Canada. Ehn, B. & Löfgren, O. 2001. Kulturanalyser. Gleerups, Malmö. 1002 1003 Elbakidze, M., Angelstam, P., Andersson, K., Nordberg, M. & Pautov, Y. 2011 1004 How does forest certification contribute to boreal biodiversity conservation? Standards and outcomes in Sweden and NW Russia? Forest Ecology and 1005 1006 Management 262(11): 1983-1995. Enander, K.-G. 2003 Skogsbrukssätt och skogspolitik 1950-2000. Report, No. 54, 1007 1008 Department of silviculture, Swedish University of Agricultural Sciences. (In 1009 Swedish.) 1010 Engberg, A. Produktspecifikation av Svenska CORINE marktäckedata, 2002. 1011 www.lantmateriet.se/upload/filer/kartor/kartor/SCMDspec.pdf 1012 Eriksson, S. & Hammer, M. 2006. The challenge of combining timber production 1013 and biodiversity conservation for long-term ecosystem functioning - A case 1014 study of Swedish boreal forestry. Forest Ecology and Management 237(1-3): 1015 208-217. 1016 Erixon, S. 1960. Svenska byar utan systematisk reglering. Nordiska Museet, 1017 Stockholm. 1018 European Commission. 1979. Council directive 79/409/EEC of 2 April 1979 on 1019 the conservation of wild birds. Council of the European Communities, 1020 European Centre for Nature Conservation. 1021 - 1992. Council directive 92/43/EEC of 21 May 1992 on the conservation of 1022 natural habitats and of wild fauna and flora. Council of the European 1023 Communities, European Centre for Nature Conservation. 1024 - 2000. Directive, 2000/60/EC of the European parliament and of the council of 1025 23rd October 2000. Establishing a framework for community action in the field 1026 of water policy. - 2010. Green infrastructure. European Commission Publications office. 1027

- European Landscape Convention. 2000. European Treaty Series No. 176, Councilof Europe.
- Fahrig, L. 2001. How much habitat is enough? Biological Conservation 100(1)65-74.
- 2002. Effect of habitat fragmentation on the extinction threshold: a synthesis.
  Ecological Applications 12(2): 346-353.
- Forest Europe. 2011. State of Europe's Forests. Ministerial Conference on the
  Protection of Forests in Europe, Liaison Unit, Oslo.
- Glasser, B.G. & Strauss, A.L. 1967/2008. The discovery of grounded theory:
  strategies for qualitative research. Aldine Transaction, New Bruinswick and
  London.
- Höjer, O. (ed.) 2009. Swedish nature conservation 100 years. Naturvårdverket,
  Stockholm.
- Hottola, J. 2009. Communities of wood-inhabiting fungi: Ecological requirements
  and responses to forest management and fragmentation. PhD-thesis, Faculty of
  Biosciences, University of Helsinki.
- & Siitonen, J. 2008. Significance of woodland key habitats for polypore
  diversity and red-listed species in boreal forests. Biodiversity and Conservation
  17: 2559-2577.
- 1047 Ihse, M. & Oostra, S. 2009. Regionala landskapsstrategier Ett rikt växt- och
  1048 djurliv. En kunskapssammanställning fallstudier. Rapport 5855,
  1049 Naturvårdverket.
- Jansson, G. & Angelstam, P. 1999. Thresholds of landscape composition for the
  presence of the long-tailed tit in a boreal landscape. Landscape Ecology 14:
  283-290.
- Jonegård, S. 2009. Skogsstyrelsens erfarenheter kring samarbetsnätverk i
   landskapet. Skogsstyrelsen, Rapport 9.
- Jönsson, M.T. & Jonsson, B.G. 2007. Assessing coarse woody debris in Swedish
  woodland key habitats: Implications for conservation and management. Forest
  Ecology and Management 242: 363-373
- 1058 Jordbruksdepartementet. 1974. Kalhyggen. Ds Jo 1974:2. Stockholm. 250 pp.
- 1059 Jordbruksutskottets betänkande 1990/91: JoU30. Om en god livsmiljö.
- 1060 Kettunen, M., Terry, A., Tucker, G. & Jones, A. 2007. Guidance on the
- maintenance of landscape features of major importance for wild flora andfauna. IEEP, Brussels, 114 pp. & Annexes.
- Korpilahti, E. & Kuuluvainen, T. (eds.) 2002. Disturbance dynamics in boreal
  forests: Defining the ecological basis of restoration and management of
  biodiversity. Silva Fennica 36(1): 1-447.
- Kortelainen, J. 2010. Old-growth forests as objects in complex spatialities. Area
   DOI: 10.1111/j.1475-4762.2010.00951.x
- 1068 Kvale, S. 1996. InterViews: An introduction to qualitative research interviewing.
  1069 Sage publications, Thousand Oaks.
- & Brinkman, S. 2008. InterViews: Learning the craft of qualitative research interviewing. Sage publications, Thousand Oaks.

- 1072 Lafortezza R., Corry R. C., Sanesi G. & Brown R. D. 2005. Quantitative
- approaches to landscape spatial planning: clues from landscape ecology. WIT
  Transactions on Ecology and the Environment 84: 239-250.
- 1075 Lambeck, R.J. 1997. Focal species: a multi-species umbrella for nature1076 conservation. Conservation Biology 11 (4): 849-856.
- 1077 Lammerts van Buren, E.M. & Blom, E.M. 1997. Hierarchical framework for the
  1078 formulation of sustainable forest management standards. Principles, criteria,
  1079 indicators. Tropenbos Foundation, Backhuys Publishers, AH Leiden, The
  1080 Netherlands. 82 pp.
- Larsson, S., Lundmark, T. & Ståhl, G. 2010. Möjligheter till intensivodling av
  skog. Slutrapport regeringsuppdrag Jo 2008/1885. Sveriges
  lantbruksuniversitet.
- 1084 Lee, K.N. 1993. Compass and Gyroscope. Island Press, Washington, D.C.
- Liljelund, L.-E., Pettersson, B. & Zackrisson, O. 1992. Skogsbruk och biologisk
  mångfald. Svensk Botanisk Tidskrift 86: 227-232.
- Lindenmayer, D. & Franklin, J.F.F. 2002. Conserving forest biodiversity: a
  comprehensive multiscaled approach. Island Press.
- Länsstyrelsen Östergötland 2007. Levande eklandskap i Östergötland regional
   landskapsstrategi 2008-2015. Rapport 2007:22.
- 1091 Lundquist, L. 1987. Implementation steering. An actor-structure approach.1092 Studentlitteratur, Lund.
- Mansourian, S., Vallauri, D. & Dudley, N. (eds.) 2006. Forest restoration in
  landscapes, beyond planting trees. Springer, New York.
- Manton, M.G., Angelstam, P. & Mikusiński, G. 2005. Modelling habitat
  suitability for deciduous forest focal species a sensitivity analysis using
  different satellite land cover data. Landscape Ecology 20: 827-839.
- Margules, C. & Sarkar, S. 2007. Systematic conservation planning. Cambridge
   University Press, Cambridge.
- MCPFE. 1993. Reslution H1. General guidelines for the sustainable managementof forests in Europe. Helsinki.
- Miljömålsrådet. 2007. Miljömålrådets uppföljning av Sveriges miljömål. De Facto
  2007. Naturvårdsverket.
- 1104 Miljömålsrådet. 2008. Miljömålen nu är det bråttom. Naturvårdsverket.
- 1105 Naturvårdsverket. 1982. Urskogar. Inventering av urskogsartade områden i
  1106 Sverige. 1 Allmän del. SNV PM 1507.
- 1107 1991. Naturvårdsplan för Sverige. En strategi för säkerställandearbetet.
  1108 Naturvårdsverket, Solna.
- 1109 1992. Skyddad natur 30 juni 1991. Naturvårdsverket. Solna.
- 1110 1997. Skogsreservat i Sverige. Rapport 4707.
- 2010a. Arbetssätt för biologisk mångfald och andra värden i ett
  landskapsperspektiv. Rapport 6342.
- 1113 2010b. Förslag till strategi för naturvårdande förvaltning av skogar och andra
- trädbärande marker i nationalparker, naturreservat och Natura 2000-områden.Remissversion 20100225.
- 1116 & Skogsstyrelsen. 2005. Nationell strategi för formellt skydd av skog.
- 1117 Naturvårdsverket, Stockholm and Skogsstyrelsen, Jönköping.

1118 Nilsson, C. & Götmark, F. 1992. Protected areas in Sweden: is natural variety 1119 adequately represented? Conserv. Biol. 6: 232-242. 1120 Nitare, J. & Norén, M. 1992. Nyckelbiotoper kartläggs i nytt projekt vid 1121 Skogsstyrelsen. Svensk Botanisk Tidskrift 86: 219-226. 1122 Nordic Council of Ministers. 1983. Representative types of nature in the Nordic 1123 countries. Nordic Council of Ministers, Berlings, Arlöv. 60 pp + map. 1124 Noss, R. F. 1990. Indicators for monitoring biodiversity: a hierarchical approach. 1125 Conservation Biology 4: 355–364. Oldertz, C. 1959. Naturskydd och landskapsvård. In: Arpi, G. (ed) Sveriges 1126 1127 skogar under 100 år. Part II: 649-658. 1128 Pennanen, J. 2002. Forest age distribution under mixed-severity fire regimes – a 1129 simulation-based analysis for middle boreal Fennoscandia. Silva Fennica 36: 1130 Rauschmayer, F., Berghöfer, A. Omann, I. & Zikos, D. 2009. Examining 1131 processes or/and outcomes? Evaluation concepts in European governance of 1132 natural resources. Environmental Policy and Governance 19: 159-173. 1133 Reese, H., Nilsson, M., Pahlén, T. G., Hagner, O., Joyce S., Tingelöf, U., Egberth, 1134 M. & Olsson, H., 2003. Countrywide estimates of forest variables using 1135 satellite data and field data from the National Forest Inventory. Ambio 32(8) 1136 542-548. 1137 Regeringens proposition 1990/91:90. En god livsmiljö. Riksdagen, Stockholm. - 1992/93:226. Om en ny skogspolitik. Riksdagen, Stockholm. 1138 1139 - 1997/98:145. Svenska miljömål. Miljöpolitik för ett hållbart Sverige. Riksdagen, 1140 Stockholm. 1141 - 2000/01:130. Svenska miljömål – delmål och åtgärdsstrategier. Riksdagen, 1142 Stockholm. 1143 - 2004/05:150. Svenska miljömål – ett gemensamt uppdrag. Riksdagen, 1144 Stockholm. 1145 - 2007/08:108. En skogspolitik i takt med tiden. Riksdagen, Stockholm. 1146 - 2008/09:214. Hållbart skydd av naturområden. Riksdagen, Stockholm. 1147 Riksdagen, Stockholm. 1148 - 2009/10:170. En enklare plan- och bygglag. Riksdagen, Stockholm. 1149 - 2009/10:169. Förändrat uppdrag för Sveaskog AB. Riksdagen, Stockholm. 1150 Rompré, G, Boucher, Y., Bélanger, L., Côté, S. & Robinson, W.G. 2010. 1151 Conserving biodiversity in managed forest landscapes: The use of critical 1152 thresholds for habitat. Forestry Chronicle 86(4): 589-596. 1153 Roberge, J.-M. & Angelstam, P. 2004. Usefulness of the umbrella species concept 1154 as a conservation tool. Conservation Biology 18(1): 76-85. 1155 - & Angelstam, P. 2006. Indicator species among resident forest birds – a cross-1156 regional evaluation in northern Europe. Biological Conservation 130: 134-147. 1157 - & Angelstam, P. 2009. Selecting species to be used as tools in the development 1158 of forest conservation targets. In: Villard, M.-A. & B.G. Jonsson (Eds). Setting 1159 conservation targets for managed forest landscapes. Cambridge University 1160 Press, Cambridge. pp. 109-128. 1161 - Angelstam, P. & Villard, M.-A. 2008. Specialised woodpeckers and naturalness 1162 in hemiboreal forests - deriving quantitative targets for conservation planning. 1163 Biological Conservation 141: 997-1012.

- 1164 Rosén, B. 1953. Naturvård. Skid- och Friluftsfrämjandet. Landby & Lundgrens 1165 boktryckeri, Malmö.
- 1166 Ryen, A. 2004. Kvalitativ intervju. Liber, Malmö.
- Sabatier, P.A. 1986. Top-down and bottom-up approaches to implementation 1167 1168 research: a critical analysis and suggested synthesis. Journal of Public Policy 1169 6(1): 21-48.
- 1170 SCB. 2009. Skyddad natur 31 dec 2009. Sveriges officiella statistik. Statistiska 1171 Meddelanden MI 41 SM 1001.
- 1172 Scott, J. M., Davis, F., Csuti, B., Noss, R., Butterfield, B., Groves, C., Anderson, 1173 H., Caicco, S., D'Erchia, D., Edwards Jr., T. C., Ulliman, J. & Wright, R. G. 1174 1993. Gap analysis: A geographic approach to protection of biological 1175
  - diversity. Wildlife Monographs 123:1-41.
- 1176 -, Heglund, P.J., Morrison, M.L., Haufler, J.B., Raphael, M.G., Wall, W.A. & Samson, F.B. (eds.) 2002. Predicting species occurrences: issues of scale and 1177 1178 accuracy. Washington DC: Island Press.
- 1179 Sjöbäck, M. 1927. Bondskogar, deras vård och utnyttjande. Skånska folkminnen.
- 1180 Skogsstyrelsen 1998a. Skogsvårdsorganisationens Utvärdering av Skogspolitiken. 1181 Skogsstyrelsen, Jönköping. Meddelande 1:1998. 103 s.
- 1182 Skogsstyrelsen. 1998b. Naturskydd och miljöarbete. Skogsstyrelsen, Jönköping. 1183 Meddelande 6:1998.
- 2007. Fördjupad utvärdering av Levande skogar. Meddelande 4. Skogsstyrelsen, 1184 1185 Jönköping.
- 1186 - 2008. Skogsbrukets frivilliga avsättningar. Meddelande 3. Skogsstyrelsen, 1187 Jönköping.
- 1188 Statskontoret. 2007. Skyddet av levande skogar. Rapport 2007:14.
- 1189 SOU. 1997a. Skydd av skogsmark. Behov och kostnader. Statens offentliga 1190 utredningar 1997:98. Huvudbetänkande. Miljövårdsberedningen.
- 1191 - 1997b. Skydd av skogsmark. Behov och kostnader. Statens offentliga 1192 utredningar 1997:98, Bilaga 4. Miljövårdsberedningen.
- 1193 - 2006. Slutbetänkande av skogsutredningen. Mervärdesskog. Del 2. Utredningens 1194 underlag A. SOU 2006:81.
- 1195 - 2009. Skog utan gräns? Betänkande från gränsskogsutredningen. Statens 1196 offentliga utredningar 2009:30.
- 1197 Sporrong, U. 1996. Odlingslandskap och landskapsbild. Studier till 1198 kulturmiljöprogram för Sverige. Riksantikvarieämbetet, Stockholm.
- 1199 Store, R. & Jokimäki, J. 2003. A GIS-based multi-scale approach to habitat 1200 suitability modelling. Ecological Modelling 169: 1-15.
- 1201 Sundberg U. & Silversides CR (eds.) 1996. Operational efficiency in forestry. 1202 Kluwer Academic Publishers, AH Dordrecht, The Netherlands.
- 1203 Svancara, L.K., Brannon, R., Scott, J.M., Groves, C.R., Noss, R.F. & Pressey, 1204 R.L. 2005. Policy-driven versus evidence-based conservation: a review of political targets and biological needs. BioScience 55(11): 989-995. 1205
- 1206 Säve, P.A. 1877. Sista paret ut. Svenska Jägarförbundets Nya Tidskrift 15: 70-86.
- 1207 Taylor, P., Fahrig, L., Henein, K. & Merriam, G. 1993. Connectivity is a vital 1208 element of landscape structure. Oikos 68 (3), 571–572.

- 1209 -, Fahrig, L. & With, K. 2006. Landscape connectivity: a return to the basics, in 1210 Crooks, K., Sanjayan, M. (Eds), Connectivity conservation. Cambridge 1211 University Press, pp. 29–43. 1212 Tear, T.H., Kareiva, P., Angermeier, P.L., Comer, P., Czech, B., Kautz, R., Landon, L., Mehlman, D., Murphy, K., Ruckelshaus, M., Scott, J.M. & 1213 1214 Wilhere, G. 2005. How much is enough? The recurrent problem of setting 1215 measurable objectives in conservation. BioScience 55(10): 836-849. 1216 Timonen, J., Siitonen, J., Gustafsson, L., Kotiaho, J.S., Stokland, J.N., Sverdrup-Thygeson, A., Mönkkönen, M. 2010. Woodland key habitats in northern 1217 1218 Europe: concepts, inventory and protection. Scandinavian Journal of Forest 1219 Research 25 (4): 309-324. 1220 United Nations. 2010. Building bridges between the state & the people - an 1221 overview of trends and developments in public administration and local 1222 governance. United Nations development programme. 1223 Vanha-Majamaa I., Jalonen J. 2001. Green tree retention in Fennoscandian 1224 forestry. Scandinavian Journal of Forest Research 16, Supplement 3: 79-90. 1225 Vucetich, J.A. & Nelson, M.P. 2010. Sustainability: virtuous or vulgar? 1226 BioScience 60(7): 539-544. 1227 Wennberg, S. & Höjer, O. 2005. Frekvensanalys av Skyddsvärd Natur (FaSN). 1228 Förekomst av värdekärnor i skogsmark. Rapport 5466, Naturvårdsverket. 1229 Wiktander, U., Olsson, O. & Nilsson, S.G. 2001. Seasonal variation in home-1230 range size, and habitat area requirement of the lesser spotted woodpecker 1231 (Dendrocopos minor) in southern Sweden. Biological Conservation 100(3) 1232 387-395. 1233 Wilhere, G. F. 2008. The how-much-is-enough myth. Conservation Biology 22: 1234 514-517. 1235 Wilson, E.O. (ed.) 1988. Biodiversity. National Academy of Science Press, 1236 Washington, DC. 1237 World Forestry Congress, XIII. 2009. Buenos Aires, Argentina. Forest 1238 Development: A Vital Balance, Findings and Strategic Actions. Findings and 1239 Strategic Actions, se: 1240 http://foris.fao.org/meetings/download/ 2009/xiii th world forestry congress/ 1241 misc documents/wfc declaration.pdf
- 1242

1243 Table 1. Definitions of the land cover variables and parameter values used for modelling of the functionality of habitat networks of

four coarse forest types. Evidence-based knowledge about representative focal species was used to select appropriate land cover data,

1245 define habitat themes, select sufficiently large patches and create rules for defining tracts in the landscape with a high probability of

1246 occurrence of local populations.

1247

Coarse forest and woodland type	Focal species	Land cover data base	Definition of habitat theme and resource density using land cover data	Minimum stand size	Rules for creating tracts (% patches and neighbour-hood size)
Old spruce	Picoides tridactylus (L.)	k-NN Sweden (1))	Spruce and conifer mixed forest >70 years except for over 70% pine or deciduous forest over 70 years (3)	10 ha	25 % 4 km <sup>2</sup>
Deciduous succession	<i>Aegithalos caudatus</i> (L.) and <i>Dendrocopos</i> <i>minor</i> (L.)	k-NN Sweden (1)	Deciduous forest over 40 years or mixed forest with minimum 20% deciduous > 40 years (4, 5)	7 ha	15 % 1 km <sup>2</sup>
Old pine	Tetrao urogallus (L.)	k-NN Sweden (1): SMD (2)	<ul> <li>1* pine older than 70 years; 0.8* conifer older than 70 years.</li> <li>k-NN Sweden and SMD: 0.5* pine and conifer mixed older than 40 and younger than 70 years or 0.5 * forest on mire (6)</li> </ul>	200 ha	25 % 16 km <sup>2</sup>
Forest- farmland edge	A. caudatus (L.) and D. minor (L.)	SMD (2) and topographic data base	Deciduous (SMD class 40), mixed (SMD class 48) forest in 200-m wide farmland buffer into the forest mask (4, 5)	1 ha buffered pixels	20 % 2 km <sup>2</sup>

(1) k-NN (k-Nearest Neighbour), Reese et al. (2003); (2) SMD (Svensk MarktäckeData), Engberg (2002); (3) Bütler et al. (2004a,b);
(4) Jansson and Angelstam (1999); (5) Wiktander et al. 2001; (6) Angelstam (2004) 

- 1252 Table 2. Summary of concepts associated to quantitative regional gap analyses
- 1253 concerning the proportion of a forest habitat or attribute that needs to be
- 1254 conserved (including protection, management and restoration) to maintain viable
- 1255 populations in an ecoregion.
- 1256
- 1257
- 1258

Variable	Description
А	The amount of a particular forest environment which species
	have adapted to in the region <sup>a</sup>
В	Today's amount
A-B	Representation
С	Performance target or norm based on knowledge about the proportion out of the area of a particular natural forest environment required for retaining a viable population;
A*C	Long- term target for the amount of a particular forest environment
B - (A*C)	Gap (if the value is negative)

1259

<sup>a</sup> in naturally dynamic boreal forest landscapes (Pennanen 2000), or traditional

1261 cultural landscape (Erixon 1960).

1262 Table 3. Summary of results of the quantitative gap analysis concerning productive forests below the mountain forest in Sweden (SOU 1997:98, Bilaga 4, 1263

1264 page 5). Using general threshold value of 20% as a target for the necessary

1265 amount of remaining habitat in the long term the following steps were taken: (I)

1266 individual assessment of 12 natural forest and 2 cultural woodland types

1267 according to their expected occurrence in the different ecoregions and (II)

1268 assessment of which of these forest types managed landscapes can deliver. The

1269 remainder (III) became the long-term target for set-aside of forests to maintain

1270 viable populations of naturally occurring species. This long-term target is satisfied

by summing up (IV) the already protected area in 1997, taking into account (V) 1271

1272 the nature values created by nature consideration and landscape planning in

1273 regular forest management, setting aside (VI) forests and woodlands with high

nature values that were not protected, (VII) including the area of wooded 1274

1275 grasslands of the cultural landscape, and finally (VIII) restore habitat by nature conservation management.

1276

1	2	7	7

Item	Description	Average proportion and regional variation of productive forests below the mountain forest region in % of 218,800 km <sup>2</sup>
Ι	Threshold rule of thumb (C in %; see Table 2)	≈20
II	Forest environments without needs for forest protection (%) (PG)	10 (4-12)
III	Long-term goal (%) with sub-components IV-XIII below	10 (8-16)
IV	Formally protected area 1997 (%)	0.8 (0.4-1.6)
V	Reduction of the need for forest protection due to functional nature considerations at the stand level (%) (PF/K)	0.9 (0.3-1.69)
VI	Short-term goals defined by existing unprotected forests with high conservation value (%) (NO and NS)	3.2 (1.9-3.5)
VII	Wooded grasslands in cultural landscape (%)	0.8 (0-2.2)
VIII	Restoration needs (%) (PF/K)	≈4 (3-11)

Table 1 Types of formally protected and	l voluntary set-aside areas (partly from Statskontoret (2007: 33)).
rable 4. Types of formally protected and	voluntary set-aside areas (party nom Statskontoret (2007. 55)).

	Nature reserve and forested parts of national parks	Biotope protection	Conservation agreement*	Voluntary set-asides
Establishment	National park 1909 Nature reserve 1964	1998	1993	1991
Aim	Conserve and develop nature of high value for plants, animals and people	Conserve smaller terrestrial or aquatic habitat for threatened plants and animals	Conserve and develop qualities for biodiversity	A complement to formal protection to satisfy the 900,000 ha target with forest with as high conservation values as possible
Size	Usually >20 ha	<20 ha	variable	>0.5 ha
Area target 1998-2010	320,000 ha	30,000 ha	50,000 ha	500,000 ha
Decision by	County Administrative Board, Municipality	Forest Agency	Land owner and Forest Agency or Municipality	Land owner
Duration	Forever	Forever	30-50 yrs	unknown
Transparency	Full	Full	Full	Variable
Level of protection	No wood harvest, management only to maintain and develop conservation values	No wood harvest, management only to maintain and develop conservation values	Wood harvest refrained; does not regulate management, but objectives are formulated in the agreement	No protection. The forest owner may, however be committed by forest certification rules for one standard revision cycles (i.e. 5 years for FSC)
Right of seller	May sell, keep with economic compensation, or get compensation land. Hunting right can be kept.	Keep with economic compensation, and hunting rights	Keep with lower compensation according to agreement	Keep land.

\* Skogsstyrelsen, Riktlinjer för Skogsstyrelsens arbete med naturvårdsavtal i skogen, protokoll nr 270, dated 2006-12-20; Naturvårdsverket, Vägledning för länsstyrelsernas arbete med naturvårdsavtal, 2007.

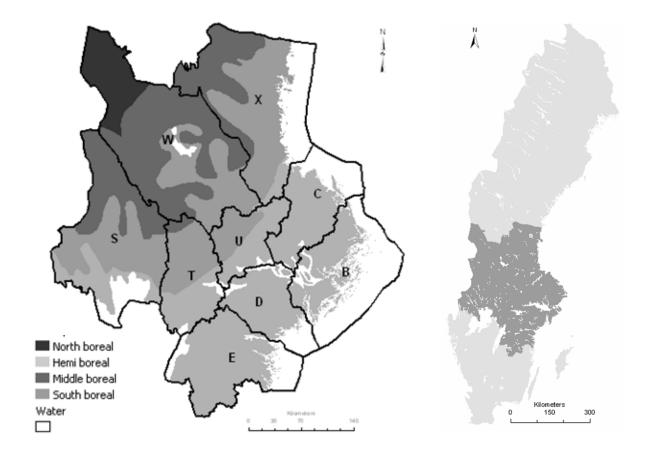


Figure 1. Maps of case study area (left, 144,877 km<sup>2</sup>) in Sweden (right) to assess functionality of patches of three natural forest types and one cultural woodland type. The area was chosen to encompass four different boreal ecoregions, and covers nine counties Stockholm (B) (16,640 km<sup>2</sup>), Uppsala (C) (12,006 km<sup>2</sup>), Södermanland (D) (8,754 km<sup>2</sup>), Östergötland (E) (14,624 km<sup>2</sup>), Värmland (S) (21 923 km<sup>2</sup>), Örebro (T) (9,685 km<sup>2</sup>), Västmanland (U) (5,690 km<sup>2</sup>), Dalarna (W) (30,405 km<sup>2</sup>) and Gävleborg (X) (25,150 km<sup>2</sup>) in south-central Sweden.

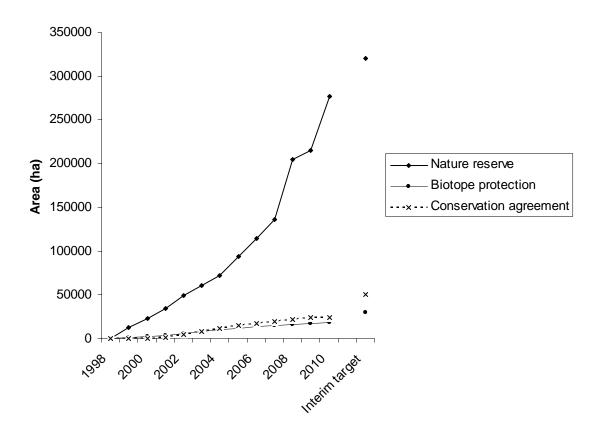


Figure 2. Development of the progress toward the interim target to be reached by the end of 2010 of formally protecting 400,000 ha in the form of nature reserves (87% fulfilled of 320,000 ha), biotope protection (60% of 30,000 ha) and conservation agreements (48% of 50,000 ha) in Sweden 1999-2010. Overall 80% of the 400,000-ha target was fulfilled by the end of 2010. Data from www.miljomal.nu (visited 2011-07-11).

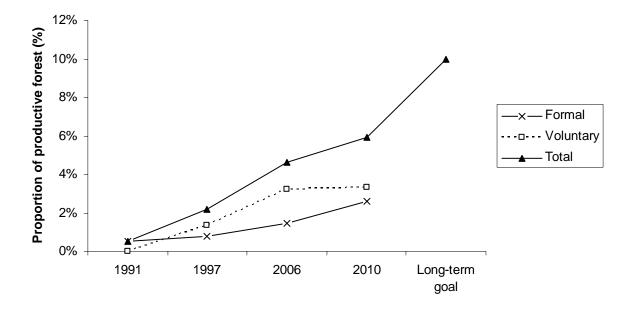


Figure 3. Development of the amount of formally protected and voluntarily set aside areas on productive forest land below the mountain forest in 1991 (Naturvårdsverket 1992:7), 1997 (SOU 1997a,b), 2006 (Regeringens proposition 2008/09:41), in 2010, and short-term goal according to SOU (1997a,b) with the objective of maintaining viable population of naturally occurring species. The voluntary set-asides from 2006 include forests with variable conservation values. Note that according to the estimates in the 1997 regional gap analysis there were 4.9% natural forest and cultural woodland areas. Hence, restoration is needed to reach long-term goal of 10%.

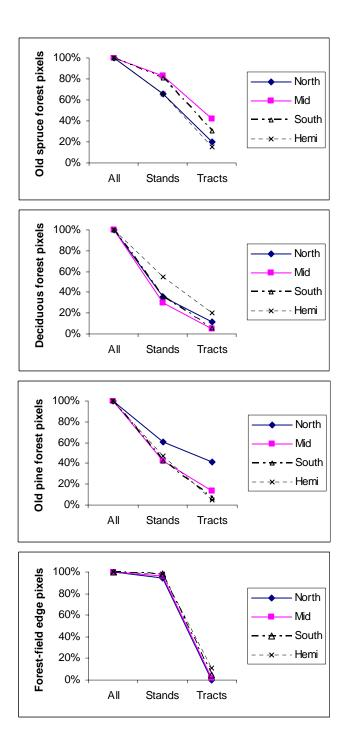


Figure 4. Results from modelling of habitat network functionality for four coarse forest types. The graphs show the proportion in percent of all 25x25 pixels of four coarse forest and woodland types which are located in sufficiently large stands for the focal species, and in functional tracts of habitat.