



# Converging and diverging burn rates in North American boreal forests from the Little Ice Age to the present

Raphaël D. Chavardès<sup>A,B,C#</sup>, Victor Danneyrolles<sup>D,\*,#</sup>, Jeanne Portier<sup>E</sup>, Martin P. Girardin<sup>B</sup>, Dorian M. Gaboriau<sup>A</sup>, Sylvie Gauthier<sup>B</sup>, Igor Drobyshev<sup>F</sup>, Dominic Cyr<sup>G</sup>, Tuomo Wallenius<sup>H</sup> and Yves Bergeron<sup>A,I</sup>

For full list of author affiliations and declarations see end of paper

#### \*Correspondence to:

Victor Danneyrolles Département de Géomatique Appliquée, Université de Sherbrooke, 2500 boulevard de l'Université, Sherbrooke, JTK 2R1, Canada

Email: victor.danneyrolles@usherbrooke.ca

<sup>#</sup>These authors contributed equally to this paper.

Received: 4 June 2022 Accepted: 16 October 2022 Published: 8 November 2022

#### Cite this:

Chavardès RD et al. (2022) International Journal of Wildland Fire 31(12), 1184–1193. doi:10.1071/WF22090

© 2022 The Author(s) (or their employer(s)). Published by CSIRO Publishing on behalf of IAWF. This is an open access article distributed under the Creative Commons Attribution-NonCommercial-NoDerivatives 4.0 International License (CC BY-NC-ND)

**OPEN ACCESS** 

#### **ABSTRACT**

**Warning.** This article contains terms, descriptions, and opinions used for historical context that may be culturally sensitive for some readers.

Background. Understanding drivers of boreal forest dynamics supports adaptation strategies in the context of climate change. Aims. We aimed to understand how burn rates varied since the early 1700s in North American boreal forests. Methods. We used 16 fire-history study sites distributed across such forests and investigated variation in burn rates for the historical period spanning 1700–1990. These were benchmarked against recent burn rates estimated for the modern period spanning 1980–2020 using various data sources. Key results. Burn rates during the historical period for most sites showed a declining trend, particularly during the early to mid 1900s. Compared to the historical period, the modern period showed less variable and lower burn rates across sites. Mean burn rates during the modern period presented divergent trends among eastern versus northwestern sites, with increasing trends in mean burn rates in most northwestern North American sites. Conclusions. The synchronicity of trends suggests that large spatial patterns of atmospheric conditions drove burn rates in addition to regional changes in land use like fire exclusion and suppression. Implications. Low burn rates in eastern Canadian boreal forests may continue unless climate change overrides the capacity to suppress fire.

**Keywords:** boreal forests, breakpoints, burn rates, Cox models, fire-history study sites, meta-analysis, survival analysis, tree cohort records.

# Introduction

Fire activity in North American boreal forests varies substantially over space and time (Gavin et al. 2007; Girardin et al. 2019; Erni et al. 2020). Some of its variation has been associated with shifts in historical climate, such as the Holocene Thermal Maximum (Marlon et al. 2013; Hoecker et al. 2020), the Little Ice Age (LIA) (Drobyshev et al. 2017), or more recently with anthropogenic climate change (Ellis et al. 2022; Jain et al. 2022). Moreover, prolonged fire exclusion (Davidson-Hunt 2003; Miller et al. 2010; Ryan et al. 2013) and the introduction of organised and mechanised fire suppression in the mid to late 20th century influenced to varying levels climate-driven fire activity in many North American boreal forests (Parisien et al. 2020; Tymstra et al. 2020). Given the growing costs of wildfire suppression and risks towards life and property worldwide (McWethy et al. 2019), there is a need to better understand the spatial and temporal dimensions of fires and their associated fire regimes. This is especially true in North American boreal forests because these sustain fundamental ecosystem services including crucial freshwater and carbon reservoirs (Gauthier et al. 2015).

Although there is evidence of surface fires in North American boreal forests, high-severity stand-replacing fires dominate in these forests (Brassard and Chen 2006;

Erni et al. 2020; Margolis et al. 2022). Analysing the age structure of forest stands and dating fire scars have proven instrumental in exposing historical dynamics of fires (Heinselman 1973; Johnson 1992). Tree cohort records are particularly useful for this work, providing information on long-term historical variability in burn rates for boreal forests where stand-replacing fires dominate (Cyr et al. 2016; Drobyshev et al. 2017). Assessing how burn rates varied over time in North American boreal forests supports research on the drivers of burn rates (Danneyrolles et al. 2021) and provides a benchmark with other burn rate metrics derived from satellite imagery (Guindon et al. 2014), multi-century lake sediment paleofire records (Waito et al. 2018), and terrestrial biosphere or earth system models (Chaste et al. 2018).

Here, we conducted a meta-analysis including 16 firehistory study sites distributed across boreal North America to estimate how burn rates shifted between 1700 and 1990. We used tree cohort records to which we applied Cox regression models to estimate historical burn rates (1700–1990) on a decadal scale. We then used Canadian and U.S. national fire databases to estimate modern burn rates (1980-2020) at each site and compared mean burn rates across historical and modern periods. Based on our results, we discuss likely drivers behind temporal shifts in burn rates during the historical period and compare temporal trends with those derived from lake sediment paleofire records. We also discuss likely drivers behind distinct spatial patterns in burn rates for the modern period. Finally, we briefly discuss the potential implication of climate change on future burn rates in North American boreal forests.

## **Methods**

# Study area

We analysed tree cohort records from 16 published fire-history studies in North American boreal forests (Fig. 1, Table 1). We selected all available studies with such records that spanned multiple centuries. The 16 studies comprise sites spanning a bioclimatic gradient from subarctic to temperate forests (Baldwin et al. 2020). Boreal forests at the sites are mostly dominated by conifers including black spruce (*Picea mariana* (Mill.) BSP), white spruce (*Picea glauca* (Moench) Voss), balsam fir (*Abies balsamea* (L.) Mill.), and jack pine (*Pinus banksiana* Lamb.), and to a lesser extent deciduous tree species including trembling aspen (*Populus tremuloides* Michx.), paper birch (*Betula papyrifera* Marshall), and balsam poplar (*Populus balsamifera* L.) (Baldwin et al. 2020). In these forests, most fires are of high-severity and stand replacing (Erni et al. 2020; Margolis et al. 2022).

# **Burn rate estimation**

For the 16 fire-history study sites, we reconstructed burn rates from tree cohort records (Table 1). Tree cohorts were identified with dendrochronological dating of initial stand establishment, considered as the time since last stand-replacing fire. In the case in which no trace of past fire events could be detected or precisely dated, for instance in uneven-aged stands where trees do not represent the first post-fire cohort, a minimum time since fire was estimated as the age of the oldest trees sampled. This estimate was considered as censored data for the subsequent survival

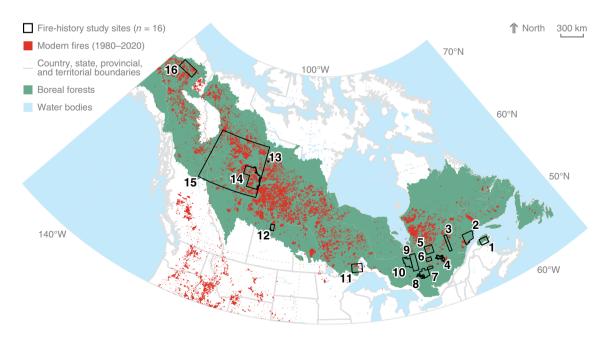


Fig. 1. Location of the 16 fire-history study sites in North American boreal forests and modern fires (1980–2020).

**Table 1.** Characteristics for the 16 fire-history study sites in North American boreal forests including mean burn rate (BR; % of study site area burned per year) estimates during the historical and modern periods.

Fire-history study site	Province, territory, or state	Area surveyed (km²)	Source	Historical period (1700-1990)				Modern period (1980–2020)
				Censored data	Record (calendar years)		Mean BR estimate (% per year)	Mean BR estimate (% per year)
					Start	End		
1: Gaspésie	QC	8669	Lauzon et al. (2007)	Υ	1790	1990	1.06	0.09
2: Côte Nord	QC	15 515	Cyr et al. (2007)	Υ	1720	1990	0.48	0.14
3: Lac-Saint-Jean	QC	7915	Bélisle et al. (2011)	Υ	1700	1990	0.37	0.20
4: Central Québec	QC	3629	Lesieur et al. (2002)	Υ	1720	1990	0.98	0.53
5: Waswanipi	QC	10 628	Le Goff et al. (2007)	Υ	1720	1990	0.74	0.56
6: Eastern Abitibi	QC	3505	Kafka et al. (2001)	Υ	1770	1990	0.77	0.49
7: Southeastern Abitibi	QC	13 319	Drobyshev et al. (2017)	Υ	1800	1990	1.02	0.00
8: Northern Témiscamingue	QC	2943	Grenier et al. (2005)	Υ	1740	1990	0.48	0.00
9: Western Abitibi	QC	16 05 1	Bergeron et al. (2004)	Υ	1700	1990	0.85	0.06
10: Lake Abitibi	ON	10 182	Lefort et al. (2003)	Υ	1730	1990	0.69	0.02
II: Central Ontario	ON	13 795	Senici et al. (2010)	Υ	1750	1990	0.46	0.60
12: Prince Albert	SK	3827	Weir et al. (2000)	N	1760	1990	3.78	0.40
13: Rutledge Lake	NT	10	Johnson (1979)	N	1770	1970	5.54	0.00
14: Wood Buffalo	АВ	41 231	Larsen (1997)	N	1700	1990	1.90	1.47
15: Northwestern Canada	AB, BC, NT	487 633	Wallenius et al. (2011)	N	1770	1990	2.37	0.77
16: Porcupine River	AK	36 000	Yarie (1981)	N	1790	1970	5.91	1.13

analyses (Cyr et al. 2016). Conversely, precisely dated time since fire information represented uncensored data for these analyses (Cyr et al. 2016). Information about censored and uncensored data was available for the eastern Canadian sites (sites 1–11 in Table 1, Fig. 1) and is consistent with the region's long fire cycles, which often exceed the longevity of the oldest trees (Drobyshev et al. 2017). From the tree cohort records, we thus obtained for each fire-history study site a time series of burn rate censored or uncensored values at a 10-year resolution, except for Rutledge Lake and Porcupine River (sites 13 and 16, respectively), which had a 20-year resolution.

We used Cox regression (Cox 1972), a semi-parametric survival model, to estimate shifts in historical burn rates independently for each of the 16 sites between 1700 and 1990. Cox models are well suited for our data compared to other types of survival analysis because no assumption about the shape of the baseline hazard function is necessary (Cyr et al. 2016). Cox models allow the fitting of a baseline hazard curve. This curve corresponds to the probability of the landscape to have burned each decade (or each 20-year window for Rutledge Lake and Porcupine River), which in our study was the estimated historical burn rate of the landscape. For each of the 16 sites, we computed bootstrapped confidence intervals in burn rates from 1000 random samples with replacement in the original datasets (i.e. 1000 bootstrapped burn rate curves). Cox models were fitted using the 'survival' package (Therneau 2020) in R version 4.0.2 (R Core Team 2020).

To detect shifts in historical burn rates, we applied a breakpoint analysis on the bootstrapped burn rate curves. Homogeneous periods in terms of mean and variance in decadal burn rates were identified with the 'cpt.meanvar' function from the 'changepoint' package in R (Killick et al. 2016). This function computes the optimal positioning for shifts in burn rates with the Pruned Exact Linear Time method (Killick et al. 2016) and applies a modified Bayes information criterion as a penalty method (Zhang and Siggmund 2007). We applied the breakpoint analysis to the bootstrapped burn rate curves of each site to obtain probabilities of finding breakpoints that were more robust than when computed from one single observed curve. For each bootstrapped curve of each site, we limited the maximum number of breakpoints to five and the minimum number of time-steps to three between two breakpoints. The significance of breakpoint probabilities at each time-step (decade or 20-year window) was determined with a Monte-Carlo permutation method. For each site, we created 1000 randomised burn rates curves (i.e. random permutation of time since last stand-replacing fire and decade or 20-year window) and computed for each time-step a probability of finding a positive or negative breakpoint by chance. Positive and negative breakpoints corresponded to shifts of higher and lower burn rates, respectively. A breakpoint was deemed significant if its bootstrapped probability was greater than expected

by chance. Non-significant breakpoints were removed from subsequent analyses. We also summarised these results across the 16 sites in the meta-analysis. For this, we calculated the proportion of sites recording a positive or negative breakpoint for each decade between 1700 and 1990. We calculated 90% confidence intervals using a Bayesian approach with an uninformative prior distribution (Gelman et al. 1997). The Bayesian approach employing the Jeffreys prior distribution for the parameter space, with Beta (1/2, 1/2), has been shown to be particularly robust under small sample sizes while also being well suited for uncertainty estimation under large ones (Brown et al. 2001).

To compare mean burn rates during historical versus modern periods at each site, we estimated modern burn rates using observational records. For all sites in Canada, we used the 1980–2020 National Fire Database polygon data (Natural Resources Canada 2021), whereas for the site in Alaska, we used the 1980–2020 combined wildland fire datasets for the U.S. (Welty and Jeffries 2021). For all sites, we calculated and compared mean burn rate estimates during the historical and modern periods.

## **Results**

The 16 fire-history study sites comprised a total area of 662 814 km², individual areas spanning 10–487 633 km² (median = 9426 km²) and records spanning 181–291 years (median = 246 years) (Table 1). Mean burn rate estimates varied across sites during the historical period (1700–1990), ranging from 0.37% per year at Lac-Saint-Jean to 5.91% per year at Porcupine River. Similarly, mean burn rate estimates varied across sites during the modern period (1980–2020) but were overall lower than their historical counterparts. No fires were recorded at Rutledge Lake, while the highest mean burn rate was estimated in Wood Buffalo at 1.47% per year. Central Ontario was the only exception for which the mean burn rate estimate was higher during the modern period (0.60% per year) relative to the historical period (0.46% per year).

Burn rates varied through time at all sites (Figs 2, 3). In particular, the period prior to the 1800s was denoted by high variability, with little distinction between sites experiencing positive and negative breakpoints in burn rates (i.e. breakpoints toward higher or lower burn rates, respectively). A large proportion of negative breakpoints in 1790, 1810, and 1820 highlighted shifting conditions towards lower burn rates for many of the fire-history study sites. A clear demarcation also occurred in 1940, with 44% of sites experiencing a negative breakpoint (90% CI [23%, 67%]) and no site recording a positive breakpoint. Among the 16 fire-history study sites, 11 (or 69% [48%, 83%]) recorded at least one negative breakpoint between 1940 and 1970, while none recorded a positive breakpoint (90% CI 0% [0%, 13%]).

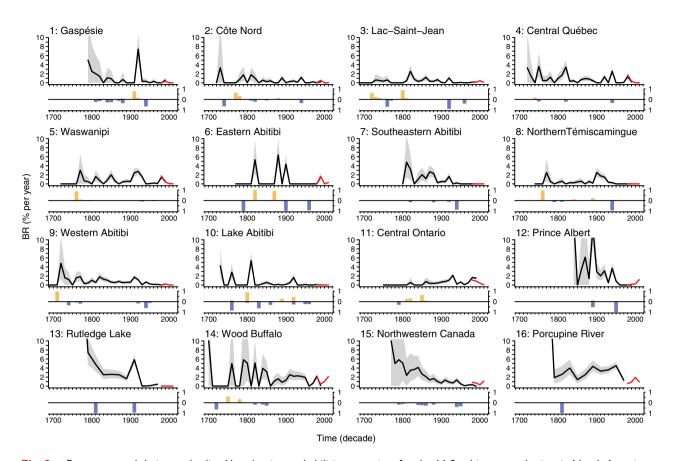


Fig. 2. Burn rates and their standardised breakpoint probabilities over time for the 16 fire-history study sites in North American boreal forests. Black curves are burn rates for the historical period (1700–1990), whereas light grey areas correspond to 90% confidence intervals derived from 1000 bootstrapped samples. Red curves are burn rates estimated for the modern period (1980–2020). Columns beneath curves are standardised probabilities of burn rate breakpoints during a given decade (or 20-year period for sites 13 and 16) calculated as the proportion of 1000 bootstraps indicating a breakpoint. Orange (blue) columns above (below) the horizontal line indicate a shift towards a higher (lower) burn rate.

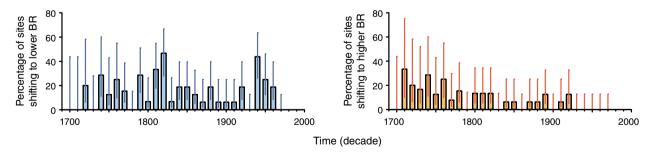


Fig. 3. Percentage of sites shifting to lower or higher burn rates (BR) over the historical period (1700–1990). Columns represent percentages whereas bars 90% confidence intervals.

### **Discussion**

For most of the 16 fire-history study sites, burn rates between 1700 and 1990 showed a particularly strong declining trend during the early- to mid-1900s, corroborating research that compiled fire-history studies in eastern Canadian boreal forests (Drobyshev *et al.* 2017). The synchronicity of this decreasing trend across most sites suggests that large spatial

patterns of atmospheric conditions drove a decline in fire activity across boreal forests of North America. In these forests, persistent ( $\geq 10$  days) blocking high pressure ridges are related with greater area burned (Macias Fauria and Johnson 2008). Such ridges generate warm and dry weather that decreases fuel moisture content and makes fuels more susceptible to ignite and combust (Skinner *et al.* 2002). As the ridge breaks down, lightning with little rain and strong

surface winds can be generated and lead to higher chances of fire ignition and spread (Flannigan and Harrington 1988). Girardin *et al.* (2006) suggest that a weakened western Canadian continental ridge and eastern Canadian polar trough during most of the 1750s–1850s was associated in central and eastern boreal forests of North America with drier climate, which would have lowered fuel moisture content and facilitated fires. However, this period was also characterised by strong volcanic eruptions that limited incoming solar radiation and lowered global temperatures between 1790 and 1830 (Wagner and Zorita 2005; Gennaretti *et al.* 2014). During these decades, we found that many sites shifted towards lower burn rates possibly associated with the eruptions, which may have decreased the risk of wildfires at least over multiple years following the eruptions.

At the end of the LIA ~150 years ago and into the 20th century, the eastern Canadian polar trough likely strengthened, limiting the inflow of dry Artic air, and increasing the amount of precipitation in central and eastern Canada (Macias Fauria and Johnson 2008; Drobyshev *et al.* 2017). During this period, we found generally fewer sites with shifts towards higher burn rates relative to earlier decades (e.g. 1710–1820), and a strong synchronous shift towards lower burn rates starting in 1940 and persisting until 1960. The strength of this shift towards lower burn rates across sites could have resulted from a cooler phase of northeastern Pacific Ocean sea-surface temperatures lasting between 1947 and 1976 and that brought moist and cool air masses towards North American boreal forests (Macias Fauria and Johnson 2006, 2008).

Apart from unfavourable atmospheric conditions towards fire, the exclusion of fire followed by the modernisation of fire suppression efforts also restricted fire activity in North American boreal forests. Prior to the 1900s, archive records reveal the application of fire as a land and resource management tool in some boreal forests by Indigenous peoples (Anderton 1999; Davidson-Hunt 2003; Ferguson 2011; Johnson and Miyanishi 2012). Population declines in many Indigenous communities during the last centuries (Waldram et al. 2006; Herring and Sattenspiel 2007) likely reduced cultural burns including prescribed fires. Moreover, policy shifts towards protecting communities and timber from fire during the 20th century likely also resulted in lowering fire ignitions and spread in some boreal forests (Hessburg et al. 2019; Bowman et al. 2020). Later in the mid to late 20th century, modernisation of fire suppression efforts in North America principally via organisation and mechanisation were shown to limit fire activity in some boreal forests of Canada (Cumming 2005; Martell and Sun 2008) and Alaska (Chapin et al. 2008). These counterindications lead us to suggest that management and suppression policies are not the primary factor leading to declining fire activity because they are regionally variable and governed by individual agencies and provinces (Tymstra et al. 2020) while declining changes are relatively synchronous.

Our findings of declining trends in boreal forest burn rates over the last centuries in North America align with similar conclusions reached from analyses of sedimentinferred biomass burning in other North American boreal forests. Paleofire records are complementary to dendrochronological datasets for the reconstruction of past fire dynamics at different scales from secular to millennial temporal windows (Higuera et al. 2011; Brossier et al. 2014). Most paleofire research in North American boreal forests finds decreasing biomass burning since the 1700s. In eastern boreal forests, paleofire reconstructions showed a decrease of regional fire frequency towards the modern period with a minimum at present compared to the past 7000 years (Hély et al. 2010). In northern Québec, reconstructions for these forests revealed decreases in biomass burned and fire size between 3000 years BP (before present) and the present (Ali et al. 2009, 2012; Remy et al. 2018) concomitant with an opening dynamic towards forest tundra over the same period (Asselin and Payette 2005). Multi-millennial charcoal records from southern boreal forests of Ontario and Manitoba revealed that biomass burning declined during the past 2000 years (Waito et al. 2015, 2018). In the central Northwest Territories, a composite paleorecord from four lakes indicated a decrease in biomass burned following the end of the LIA (Gaboriau et al. 2020), although extreme wildfire years with large fires were more recurrent in the last two decades (Gaboriau et al. 2022). In the southwestern Yukon, a postglacial reconstruction of fire history inferred from sediment charcoal records showed a significant increase in fire frequency at ~1000 years BP, before a large decrease until the present (Prince et al. 2018). In eastern Alaska, Kelly et al. (2013) suggested a peak of fire activity around 1000-500 years BP during the Medieval Climate Anomaly, a warm and drought-prone period, followed by a large decrease in biomass burning until recent decades when fire frequency and biomass burning increased sharply.

Compared to the historical period (1700-1990), the modern period (1980-2020) showed less variability in mean burn rates across fire-history study sites and lower mean burn rates at all sites except in Central Ontario, indicating that fire activity in North American boreal forests has predominantly decreased over the combined windows of analysis, and that burn rates during the modern period are broadly within the historical range of variability. We also found that mean burn rates during the modern period presented different trends among eastern Canadian versus northwestern North American sites (sites 1-11 vs 12-16). Low mean burn rates ( $\leq 0.20\%$  per year) over the modern period for most sites in Québec and eastern Ontario (sites 1–3 and 7–10) were consistent with commonly high summer moisture that limited wildfire risks during the 20th and early 21st centuries in eastern Canada (Girardin and Wotton 2009). Empirical data and modelling notably highlighted the limitation on ignition imposed by the regionally wet and cool climate, although mild increases in fire activity

were also reported in the latter half of the 20th century with drier climate (Chaste et al. 2018). In comparison, most of the sites in northwestern North America (sites 12 and 14-16) revealed increasing trends in mean burn rates over the modern period, corroborating findings of increasing area burned and number of large fires in western Canada over the last half-century (Hanes et al. 2019). Similar findings were also reported in Alaska, with the 2000s showing greater burned areas than the preceding six decades (Kasischke et al. 2010). These increases in burned areas were attributed to significantly warmer and drier climate over the later half of the 20th and early 21st centuries in western Canada (Whitman et al. 2022) and Alaska (Kelly et al. 2013). As warmer and possibly drier climate may well override the capacity to suppress fire (Flannigan et al. 2009) it remains uncertain if the observed decrease of burn rates in eastern Canadian boreal forests will continue in the future. Temperature increases in the order of +4 to  $+6^{\circ}$ C would be unprecedented and could very well reverse these trends, to the point where irreversible changes in forest composition and loss of forest cover could occur (Chaste et al. 2019; Augustin et al. 2022; Boulanger et al. 2022). Projections of future fire activity in the region indicate statistically significant increases by 2061-2100 (Girardin and Mudelsee 2008). Such projections suggest that we can expect reconvergence of burned area patterns between sites in eastern Canada and those in northwestern North America by mid to late 21st century.

### References

- Ali AA, Carcaillet C, Bergeron Y (2009) Long-term fire frequency variability in the eastern Canadian boreal forest: the influences of climate vs. local factors. *Global Change Biology* **15**, 1230–1241. doi:10.1111/j.1365-2486.2009.01842.x
- Ali AA, Blarquez O, Girardin MP, Hély C, Tinquaut F, El Guellab A, Valsecchi V, Terrier A, Bremond L, Genries A, Gauthier S, Bergeron Y (2012) Control of the multimillennial wildfire size in boreal North America by spring climatic conditions. *Proceedings of the National Academy of Sciences* **109**, 20966–20970. doi:10.1073/pnas.1203467109
- Anderton JB (1999) Native American, fire-maintained blueberry patches in the coastal pine forests of the northern Great Lakes. *Great Lakes Geographer* **6**, 29–39.
- Asselin H, Payette S (2005) Late Holocene opening of the forest tundra landscape in northern Québec, Canada. *Global Ecology and Biogeography* **14**, 307–313. doi:10.1111/j.1466-822x.2005.00157.x
- Augustin F, Girardin MP, Terrier A, Grondin P, Lambert MC, Leduc A, Bergeron Y (2022) Projected changes in fire activity and severity feedback in the spruce-feather moss forest of western Quebec, Canada. *Trees, Forests and People* 8, 100229. doi:10.1016/j.tfp.2022.100229
- Baldwin K, Allen L, Basquill S, Chapman K, Downing D, Flynn N, MacKenzie W, Major M, Meades W, Meidinger D, Morneau C, Saucier J-P, Thorpe J, Uhlig P (2020) Vegetation zones of Canada: A biogeoclimatic perspective. Information Report GLC-X-25F. (Natural Resources Canada, Canadian Forest Service, Great Lakes Forestry Centre: Sault Ste. Marie, ON)
- Bélisle AC, Gauthier S, Cyr D, Bergeron Y, Morin H (2011) Fire regime and old-growth boreal forests in central Quebec, Canada: An ecosystem management perspective. *Silva Fennica* **45**, 889–908. doi:10.14214/sf.77
- Bergeron Y, Gauthier S, Flannigan M, Kafka V (2004) Fire regimes at the transition between mixedwood and coniferous boreal forest in Northwestern Quebec. *Ecology* **85**, 1916–1932. doi:10.1890/02-0716

- Boulanger Y, Pascual J, Bouchard M, D'Orangeville L, Périé C, Girardin MP (2022) Multi-model projections of tree species performance in Quebec, Canada under future climate change. *Global Change Biology* **28**, 1884–1902. doi:10.1111/gcb.16014
- Bowman DMJS, Kolden CA, Abatzoglou JT, Johnston FH, van der Werf GR, Flannigan M (2020) Vegetation fires in the Anthropocene. *Nature Reviews Earth & Environment* 1, 500–515. doi:10.1038/s43017-020-0085-3
- Brassard BW, Chen HYH (2006) Stand structural dynamics of North American boreal forests. *Critical Reviews in Plant Sciences* **25**, 115–137. doi:10.1080/07352680500348857
- Brossier B, Oris F, Finsinger W, Asselin H, Bergeron Y, Ali AA (2014) Using tree-ring records to calibrate peak detection in fire reconstructions based on sedimentary charcoal records. *The Holocene* **24**, 635–645. doi:10.1177/0959683614526902
- Brown LD, Cai TT, DasGupta A (2001) Interval estimation for a binomial proportion. *Statistical Science* **16**, 101–133. doi:10.1214/ss/1009213286
- Chapin FS, Trainor SF, Huntington O, Lovecraft AL, Zavaleta E, Natcher DC, McGuire AD, Nelson JL, Ray L, Calef M, Fresco N, Huntington H, Rupp TS, DeWilde L, Naylor RL (2008) Increasing wildfire in Alaska's boreal forest: Pathways to potential solutions of a wicked problem. *BioScience* **58**, 531–540. doi:10.1641/B580609
- Chaste E, Girardin MP, Kaplan JO, Portier J, Bergeron Y, Hély C (2018) The pyrogeography of eastern boreal Canada from 1901 to 2012 simulated with the LPJ-LMfire model. *Biogeosciences* **15**, 1273–1292. doi:10.5194/bg-15-1273-2018
- Chaste E, Girardin MP, Kaplan JO, Bergeron Y, Hély C (2019) Increases in heat-induced tree mortality could drive reductions of biomass resources in Canada's managed boreal forest. *Landscape Ecology* **34**, 403–426. doi:10.1007/s10980-019-00780-4
- Cox DR (1972) Regression models and life-tables. *Journal of the Royal Statistical Society: Series B (Methodological)* **34**, 187–202. doi:10.1111/j.2517-6161.1972.tb00899.x
- Cumming SG (2005) Effective fire suppression in boreal forests. Canadian Journal of Forest Research 35, 772–786. doi:10.1139/x04-174
- Cyr D, Gauthier S, Bergeron Y (2007) Scale-dependent determinants of heterogeneity in fire frequency in a coniferous boreal forest of eastern Canada. *Landscape Ecology* **22**, 1325–1339. doi:10.1007/s10980-007-9109-3
- Cyr D, Gauthier S, Boulanger Y, Bergeron Y (2016) Quantifying fire cycle from dendroecological records using survival analyses. *Forests* 7, 131. doi:10.3390/f7070131
- Danneyrolles V, Cyr D, Girardin MP, Gauthier S, Asselin H, Bergeron Y (2021) Influences of climate fluctuations on northeastern North America's burned areas largely outweigh those of European settlement since AD 1850. *Environmental Research Letters* **16**, 114007. doi:10.1088/1748-9326/ac2ce7
- Davidson-Hunt IJ (2003) Indigenous lands management, cultural landscapes and Anishinaabe people of Shoal Lake, Northwestern Ontario, Canada. *Environments* 31, 21–42.
- Drobyshev I, Bergeron Y, Girardin M P, Gauthier S, Ols C, Ojal J (2017) Strong gradients in forest sensitivity to climate change revealed by dynamics of forest fire cycles in the post little ice age era. *Journal of Geophysical Research: Biogeosciences* **122**, 2605–2616. doi:10.1002/2017JG003826
- Ellis TM, Bowman DMJS, Jain P, Flannigan MD, Williamson GJ (2022) Global increase in wildfire risk due to climate-driven declines in fuel moisture. *Global Change Biology* **28**, 1544–1559. doi:10.1111/gcb. 16006
- Erni S, Wang XL, Taylor S, Boulanger Y, Swystun T, Flannigan M, Parisien MA (2020) Developing a two-level fire regime zonation system for Canada. *Canadian Journal of Forest Research* **50**, 259–273. doi:10.1139/cjfr-2019-0191
- Ferguson T (2011) "Careless fires" and "smoaky weather": the documentation of prescribed burning in the Peace–Athabasca trading post journals 1818–1899. *The Forestry Chronicle* **87**, 414–419. doi:10.5558/tfc2011-031
- Flannigan MD, Harrington JB (1988) A study of the relation of meteorological variables to monthly provincial area burned by wildfire in Canada (1953–80). *Journal of Applied Meteorology* **27**, 441–452. doi:10.1175/1520-0450(1988)027<0441:ASOTRO>2.0.CO;2

- Flannigan MD, Krawchuk MA, de Groot WJ, Wotton BM, Gowman LM (2009) Implications of changing climate for global wildland fire. *International Journal of Wildland Fire* 18, 483–507. doi:10.1071/WF08187
- Gaboriau DM, Remy CC, Girardin MP, Asselin H, Hély C, Bergeron Y, Ali AA (2020) Temperature and fuel availability control fire size/severity in the boreal forest of central Northwest Territories, Canada. *Quaternary Science Reviews* **250**, 106697. doi:10.1016/j.quascirev. 2020.106697
- Gaboriau DM, Asselin H, Ali AA, Hély C, Girardin MP (2022) Drivers of extreme wildfire years in the 1965–2019 fire regime of the Thcho First Nation territory, Canada. *Écoscience* **29**, 249–265. doi:10.1080/11956860.2022.2070342
- Gauthier S, Bernier P, Kuuluvainen T, Shvidenko AZ, Schepaschenko DG (2015) Boreal forest health and global change. *Science* **349**, 819–822. doi:10.1126/science.aaa9092
- Gavin DG, Hallett DJ, Hu FS, Lertzman KP, Prichard SJ, Brown KJ, Lynch JA, Bartlein P, Peterson DL (2007) Forest fire and climate change in western North America: insights from sediment charcoal records. Frontiers in Ecology and the Environment 5, 499–506. doi:10.1890/060161
- Gelman A, Carlin JB, Stern HS, Rubin DB (1997) 'Bayesian Data Analysis.' (Chapman and Hall: London, UK)
- Gennaretti F, Arseneault D, Nicault A, Perreault L, Bégin Y (2014) Volcano-induced regime shifts in millennial tree-ring chronologies from northeastern North America. *Proceedings of the National Academy of Sciences* 111, 10077–10082. doi:10.1073/pnas. 1324220111
- Girardin MP, Mudelsee M (2008) Past and future changes in Canadian boreal wildfire activity. *Ecological Applications* **18**, 391–406. doi:10.1890/07-0747.1
- Girardin MP, Wotton BM (2009) Summer moisture and wildfire risks across Canada. *Journal of Applied Meteorology and Climatology* **48**, 517–533. doi:10.1175/2008JAMC1996.1
- Girardin MP, Tardif JC, Flannigan MD, Bergeron Y (2006) Synoptic-scale atmospheric circulation and boreal Canada summer drought variability of the past three centuries. *Journal of Climate* 19, 1922–1947. doi:10.1175/JCLI3716.1
- Girardin MP, Portier J, Remy CC, Ali AA, Paillard J, Blarquez O, Asselin H, Gauthier S, Grondin P, Bergeron Y (2019) Coherent signature of warming-induced extreme sub-continental boreal wildfire activity 4800 and 1100 years BP. *Environmental Research Letters* 14, 124042. doi:10.1088/1748-9326/ab59c9
- Grenier DJ, Bergeron Y, Kneeshaw D, Gauthier S (2005) Fire frequency for the transitional mixedwood forest of Timiskaming, Quebec, Canada. *Canadian Journal of Forest Research* **35**, 656–666. doi:10.1139/x05-005
- Guindon L, Bernier PY, Beaudoin A, Pouliot D, Villemaire P, Hall RJ, Latifovic R, St-Amant R (2014) Annual mapping of large forest disturbances across Canada's forests using 250 m MODIS imagery from 2000 to 2011. Canadian Journal of Forest Research 44, 1545–1554. doi:10.1139/cjfr-2014-0229
- Hanes CC, Wang XL, Jain P, Parisien MA, Little JM, Flannigan MD (2019) Fire-regime changes in Canada over the last half century. Canadian Journal of Forest Research 49, 256–269. doi:10.1139/cjfr-2018-0293
- Heinselman ML (1973) Fire in the virgin forests of the Boundary Waters Canoe Area, Minnesota. *Quaternary Research* 3, 329–382. doi:10.1016/0033-5894(73)90003-3
- Hély C, Girardin MP, Ali AA, Carcaillet C, Brewer S, Bergeron Y (2010) Eastern boreal North American wildfire risk of the past 7000 years: A model-data comparison. *Geophysical Research Letters* 37, L14709. doi:10.1029/2010GL043706
- Herring DA, Sattenspiel L (2007) Social contexts, syndemics, and infectious disease in northern Aboriginal populations. *American Journal of Human Biology* **19**, 190–202. doi:10.1002/ajhb.20618
- Hessburg PF, Miller CL, Parks SA, Povak NA, Taylor AH, Higuera PE, Prichard SJ, North MP, Collins BM, Hurteau MD, Larson AJ, Allen CD, Stephens SL, Rivera-Huerta H, Stevens-Rumann CS, Daniels LD, Gedalof Z, Gray RW, Kane VR, Churchill DJ, Hagmann RK, Spies TA, Cansler CA, Belote RT, Veblen TT, Battaglia MA, Hoffman C, Skinner CN, Safford HD, Salter RB (2019) Climate, environment, and disturbance history govern resilience of western North American

- forests. Frontiers in Ecology and Evolution 7, 239. doi:10.3389/fevo. 2019.00239
- Higuera PE, Whitlock C, Gage JA (2011) Linking tree-ring and sediment-charcoal records to reconstruct fire occurrence and area burned in subalpine forests of Yellowstone National Park, USA. *The Holocene* **21**, 327–341. doi:10.1177/0959683610374882
- Hoecker TJ, Higuera PE, Kelly R, Hu FS (2020) Arctic and boreal paleofire records reveal drivers of fire activity and departures from Holocene variability. *Ecology* **101**, 1–17. doi:10.1002/ecy.3096
- Jain P, Castellanos-Acuna D, Coogan SCP, Abatzoglou JT, Flannigan MD (2022) Observed increases in extreme fire weather driven by atmospheric humidity and temperature. *Nature Climate Change* 12, 63–70. doi:10.1038/s41558-021-01224-1
- Johnson EA (1979) Fire recurrence in the subarctic and its implications for vegetation composition. *Canadian Journal of Botany* **57**, 1374–1379. doi:10.1139/b79-171
- Johnson EA (1992) 'Fire and vegetation dynamics: studies from the North American boreal forest.' Cambridge studies in ecology. (Cambridge University Press: Cambridge, UK) doi:10.1017/CBO9780511623516
- Johnson EÅ, Miyanishi K (2012) The boreal forest as a cultural landscape. *Annals of the New York Academy of Sciences* **1249**, 151–165. doi:10.1111/j.1749-6632.2011.06312.x
- Kafka V, Gauthier S, Bergeron Y (2001) Fire impacts and crowning in the boreal forest: Study of a large wildfire in western Quebec. *International Journal of Wildland Fire* 10, 119–127. doi:10.1071/ WF01012
- Kasischke ES, Verbyla DL, Rupp TS, McGuire AD, Murphy KA, Jandt R, Barnes JL, Hoy EE, Duffy PA, Calef M, Turetsky MR (2010) Alaska's changing fire regime Implications for the vulnerability of its boreal forests. *Canadian Journal of Forest Research* **40**, 1313–1324. doi:10.1139/X10-098
- Kelly R, Chipman ML, Higuera PE, Stefanova I, Brubaker LB, Hu FS (2013) Recent burning of boreal forests exceeds fire regime limits of the past 10,000 years. Proceedings of the National Academy of Sciences 110, 13055–13060. doi:10.1073/pnas.1305069110
- Killick R, Haynes K, Eckley IA (2016) 'changepoint': An R package for changepoint analysis. Available at https://CRAN.R-project.org/package=changepoint [accessed 31 March 2022]
- Larsen CPS (1997) Spatial and temporal variations in boreal forest fire frequency in northern Alberta. *Journal of Biogeography* **24**, 663–673. doi:10.1111/j.1365-2699.1997.tb00076.x
- Lauzon È, Kneeshaw D, Bergeron Y (2007) Reconstruction of fire history (1680–2003) in Gaspesian mixedwood boreal forests of eastern Canada. *Forest Ecology and Management* **244**, 41–49. doi:10.1016/j. foreco.2007.03.064
- Lefort P, Gauthier S, Bergeron Y (2003) The influence of fire weather and land use on the fire activity of the Lake Abitibi area, eastern Canada. *Forest Science* **49**, 509–521. doi:10.1093/forestscience/49. 4.509
- Le Goff H, Flannigan MD, Bergeron Y, Girardin MP (2007) Historical fire regime shifts related to climate teleconnections in the Waswanipi area, central Quebec, Canada. *International Journal of Wildland Fire* **16**, 607–618. doi:10.1071/WF06151
- Lesieur D, Gauthier S, Bergeron Y (2002) Fire frequency and vegetation dynamics for the south-central boreal forest of Quebec, Canada. *Canadian Journal of Forest Research* **32**, 1996–2009. doi:10.1139/x02-113
- Macias Fauria M, Johnson EA (2006) Large-scale climatic patterns control large lightning fire occurrence in Canada and Alaska forest regions. *Journal of Geophysical Research: Biogeosciences* 111, G04008. doi:10.1029/2006JG000181
- Macias Fauria M, Johnson EA (2008) Climate and wildfires in the North American boreal forest. *Philosophical Transactions of the Royal Society B: Biological Sciences* **363**, 2315–2327. doi:10.1098/rstb. 2007.2202
- Margolis EQ, Guiterman CH, Chavardès RD, Coop JD, Copes-Gerbitz K, Dawe DA, Falk DA, Johnston JD, Larson E, Li H, Marschall JM, Naficy CE, Naito AT, Parisien M-A, Parks SA, Portier J, Poulos HM, Robertson KM, Speer JH, Stambaugh M, Swetnam TW, Tepley AJ, Thapa I, Allen CD, Bergeron Y, Daniels LD, Fulé PZ, Gervais D, Girardin MP, Harley GL, Harvey JE, Hoffman KM, Huffman JM, Hurteau MD, Johnson LB, Lafon CW, Lopez MK, Maxwell RS, Meunier J, North M, Rother MT, Schmidt MR, Sherriff RL,

- Stachowiak LA, Taylor A, Taylor EJ, Trouet V, Villarreal ML, Yocom LL, Arabas KB, Arizpe AH, Arseneault D, Tarancón AA, Baisan C, Bigio E, Biondi F, Cahalan GD, Caprio A, Cerano-Paredes J, Collins BM, Dey DC, Drobyshev I, Farris C, Fenwick MA, Flatley W, Floyd ML, Gedalof Z, Holz A, Howard LF, Huffman DW, Iniguez J, Kipfmueller KF, Kitchen SG, Lombardo K, McKenzie D, Merschel AG, Metlen KL, Minor J, O'Connor CD, Platt L, Platt WJ, Saladyga T, Stan AB, Stephens S, Sutheimer C, Touchan R, Weisberg PJ (2022) The North American tree-ring fire-scar network. *Ecosphere* 13, e4159. doi:10.1002/ecs2.4159
- Marlon JR, Bartlein PJ, Daniau AL, Harrison SP, Maezumi SY, Power MJ, Tinner W, Vanniére B (2013) Global biomass burning: A synthesis and review of Holocene paleofire records and their controls. *Quaternary Science Reviews* **65**, 5–25. doi:10.1016/j.quascirev. 2012.11.029
- Martell DL, Sun H (2008) The impact of fire suppression, vegetation, and weather on the area burned by lightning-caused forest fires in Ontario. *Canadian Journal of Forest Research* **38**, 1547–1563. doi:10.1139/X07-210
- McWethy DB, Schoennagel T, Higuera PE, Krawchuk M, Harvey BJ, Metcalf EC, Schultz C, Miller C, Metcalf AL, Buma B, Virapongse A, Kulig JC, Stedman RC, Ratajczak Z, Nelson CR, Kolden C (2019) Rethinking resilience to wildfire. *Nature Sustainability* **2**, 797–804. doi:10.1038/s41893-019-0353-8
- Miller AM, Davidson-Hunt IJ, Peters P (2010) Talking about fire: Pikangikum first nation elders guiding fire management. *Canadian Journal of Forest Research* **40**, 2290–2301. doi:10.1139/X10-177
- Natural Resources Canada (2021) Canadian Wildland Fire Information System, CWFIS Datamart, National Fire Database fire polygon data. Government of Canada. Available at https://cwfis.cfs.nrcan.gc.ca/datamart [verified 26 April 2022]
- Parisien MA, Barber QE, Hirsch KG, Stockdale CA, Erni S, Wang XL, Arseneault D, Parks SA (2020) Fire deficit increases wildfire risk for many communities in the Canadian boreal forest. *Nature Communications* 11, 2121. doi:10.1038/s41467-020-15961-y
- Prince TJ, Pisaric MFJ, Turner KW (2018) Postglacial reconstruction of fire history using sedimentary charcoal and pollen from a small lake in southwest Yukon Territory, Canada. *Frontiers in Ecology and Evolution* **6**, 1–16. doi:10.3389/fevo.2018.00209
- R Core Team (2020) 'R: A language and environment for statistical computing.' (R Foundation for Statistical Computing: Vienna, Austria)
- Remy CC, Fouquemberg C, Asselin H, Andrieux B, Magnan G, Brossier B, Grondin P, Bergeron Y, Talon B, Girardin MP, Blarquez O, Bajolle L, Ali AA (2018) Guidelines for the use and interpretation of palaeofire reconstructions based on various archives and proxies. *Quaternary Science Reviews* 193, 312–322. doi:10.1016/j.quascirev.2018.06.010
- Ryan KC, Knapp EE, Varner JM (2013) Prescribed fire in North American forests and woodlands: history, current practice, and challenges. *Frontiers in Ecology and the Environment* 11, e15–e24. doi:10.1890/120329

- Senici D, Chen HYH, Bergeron Y, Cyr D (2010) Spatiotemporal variations of fire frequency in central boreal forest. *Ecosystems* 13, 1227–1238. doi:10.1007/s10021-010-9383-9
- Skinner WR, Flannigan MD, Stocks BJ, Martell DL, Wotton BM, Todd JB, Mason JA, Logan KA, Bosch EM (2002) A 500 hPa synoptic wildland fire climatology for large Canadian forest fires, 1959–1996. *Theoretical and Applied Climatology* **71**, 157–169. doi:10.1007/s007040200002
- Therneau TM (2020) 'survival': An R package for survival analysis.

  Available at https://CRAN.R-project.org/package = survival [accessed 31 March 2022]
- Tymstra C, Stocks BJ, Cai XL, Flannigan MD (2020) Wildfire management in Canada: Review, challenges and opportunities. *Progress in Disaster Science* 5, 100045. doi:10.1016/j.pdisas.2019.100045
- Wagner S, Zorita E (2005) The influence of volcanic, solar and CO<sub>2</sub> forcing on the temperatures in the Dalton Minimum (1790–1830): A model study. *Climate Dynamics* **25**, 205–218. doi:10.1007/s00382-005-0029-0
- Waito J, Girardin MP, Tardif JC, Hély C, Blarquez O, Ali AA (2015) Fire and climate: Using the past to predict the future. In 'Routledge Handbook of Forest Ecology'. (Eds KSH Peh, RT Corlett, Y Bergeron) pp. 476–487. (Routledge: London, UK)
- Waito J, Girardin MP, Tardif JC, Conciatori F, Bergeron Y, Ali AA (2018) Recent fire activity in the boreal eastern interior of North America is below that of the past 2000 yr. *Ecosphere* **9**, e02287. doi:10.1002/ecs2.2287
- Waldram J, Herring DA, Young TK (2006) 'Aboriginal health in Canada: Historical, cultural, and epidemiological perspectives.' (University of Toronto Press: Toronto, ON)
- Wallenius TH, Pennanen J, Burton PJ (2011) Long-term decreasing trend in forest fires in northwestern Canada. *Ecosphere* 2, art53. doi:10.1890/ES11-00055.1
- Weir JMH, Johnson EA, Miyanishi K (2000) Fire frequency and the spatial age mosaic of the mixed-wood boreal forest in western Canada. *Ecological Applications* **10**, 1162–1177. doi:10.1890/1051-0761(2000)010[1162:FFATSA]2.0.CO;2
- Welty JL, Jeffries MI (2021) Combined wildland fire datasets for the United States and certain territories, 1800s-Present. United States Geological Survey data release. United States Department of the Interior. Available at https://www.sciencebase.gov/catalog/item/5ee13de982ce3bd58d7be7e7, doi:10.5066/P9ZXGFY3 [verified 26 April 2022]
- Whitman E, Parks SA, Holsinger LM, Parisien MA (2022) Climate-induced fire regime amplification in Alberta, Canada. *Environmental Research Letters* **17**, 055003. doi:10.1088/1748-9326/ac60d6
- Yarie J (1981) Forest fire cycles and life tables: a case study from interior Alaska *Canadian Journal of Forest Research* 11(3), 554–562. doi:10.1139/x81-076
- Zhang NR, Siegmund DO (2007) A Modified Bayes Information Criterion with Applications to the Analysis of Comparative Genomic Hybridization Data. *Biometrics* **63**, 22–32. doi:10.1111/j.1541-0420.2006.00662.x

Data availability. The data that support this study are archived at the International Research Laboratory on Cold Forests in Quebec, Canada, and can be shared upon reasonable request to the corresponding author.

Conflicts of interest. The authors declare no conflicts of interest.

Declaration of funding. Funding for this research was provided by the Fonds de recherche du Québec – Nature et technologie (R.D. Chavardès), and the Natural Sciences and Engineering Research Council of Canada (M.P. Girardin).

Acknowledgements. We thank the anonymous reviewers and editor for their constructive comments. We also thank E.A. Johnson for sharing information about fire-history data.

### Author affiliations

- Anstitut de recherche sur les forêts, Université du Québec en Abitibi-Témiscamingue, 445 boulevard de l'Université, Rouyn-Noranda, QC J9X 5E4, Canada.
- <sup>B</sup>Laurentian Forestry Centre, Canadian Forest Service, Natural Resources Canada, 1055 du P.E.P.S., P.O. Box 10380, Stn. Sainte-Foy, QC GIV 4C7, Canada.
- <sup>C</sup>Atlantic Forestry Centre, Canadian Forest Service, Natural Resources Canada, 1350 Regent Street, P.O. Box 4000, Fredericton, NB E3B 5P7, Canada.
- Département de Géomatique Appliquée, Université de Sherbrooke, 2500 boulevard de l'Université, Sherbrooke, JIK 2R1, Canada.
- <sup>E</sup>Forest Resources and Management, Swiss Federal Institute for Forest, Snow and Landscape Research WSL, III Zürcherstrasse, Birmensdorf, 8903, Switzerland.
- FSouthern Swedish Forest Research Centre, Swedish University of Agricultural Sciences, Box 49, Alnarp, 230 53, Sweden.
- <sup>G</sup>Environment and Climate Change Canada, Science and Technology Branch, 351 Saint-Joseph Boulevard, Gatineau, J8Y 3Z5, Canada.
- <sup>H</sup>Faculty of Biological and Environmental Sciences, University of Helsinki, P.O. Box 27, Helsinki, Fl-00014, Finland.
- Centre d'étude de la forêt, Université du Québec à Montréal, Case postale 8888, Succursale Centre-ville, Montréal, QC H3C 3P8, Canada.