



COST Action "Integrated DSS for delivery of ecosystem services based on EU forest policies" (DSS4ES), WG 1 Report of Task 1.1

Investigation of data for decision-support in forest-related natural resources management – with a focus on spatial data on European and national level



DECISION SUPPORT SYSTEMS FOR ECOSYSTEM SERVICES

This publication is based upon work from COST Action CA22141, DSS4ES, supported by COST (European Cooperation in Science and Technology). COST is a funding agency for research and innovation networks. Our Actions help connect research initiatives across Europe and enable scientists to grow their ideas by sharing them with their peers. This boosts their research, career and innovation.





Funded by the European Union





COST Action "Integrated DSS for delivery of ecosystem services based on EU forest policies" (DSS4ES), WG 1 Report of Task 1.1

WG 1 Leader: Dr. Janina Kleemann

Martin-Luther-University Halle-Wittenberg, Institute of Geosciences and Geography, Department of Sustainable Landscape Development, Halle (Saale), Germany, Email: janina.kleemann@geo.uni-halle.de

<u>Country reports</u> (countries alphabetically sorted) Albania: Albina Sinani, Jostina Dhimitri Austria: Harald Vacik, Markus Koller Bosnia and Herzegovina: Vladimir Stupar Czech Republic: Michal Synek, Jan Máslo Germany: Daniel Gruschwitz, Svenja Dobelmann, Madina Gast, Michael Thiel, Janina Kleemann Ireland: Francesco Martini, Markus Eichhorn Italy: Simone Corrado Latvia: Ivo Vinogradovs Lithuania: Gintautas Mozgeris Poland: Andrzej Talarczyk, Nugraha Akbar Nurrochmat, Wojciech Kędziora Portugal: Sofia Corticeiro Romania: Bogdan Popa, Aureliu Halalisan, Mihai Hapa, Nicolae Talpa Serbia: Sonja Tarčak, Ilija Đorđević, Miljana Marković Slovakia: Martina Štěrbová, Yvonne Brodrechtová, Ján Tuček, Róbert Sedmák Slovenia: Andrej Bončina, Aleš Poljanec Spain: Fernando Pérez-Rodríguez Sweden: Jacob Parry, Rubén Valbuena Turkey: Fatih Sivrikaya, Alkan Günlü, Derya Mumcu Küçüker, Sinan Bulut, Zennure Uçar, Hasan Aksoy, Enes Cengiz, Mehtap Koç, Selim Bayraktar

Report to be cited as: Kleemann, J., Dobelmann, S., Aksoy, H., Bayraktar, S., Bončina, A., Brodrechtová, Y., Bulut, S., Cengiz, E., Corrado, S., Corticeiro, S., Dhimitri, J., Đorđević, I., Eichhorn, M., Gast, M., Günlü, A., Gruschwitz, D., Halalisan, A., Hapa, M., Kędziora, W., Koç, M., Koller, M., Küçüker, D.M., Marković, M., Máslo, J., Martini, F., Mozgeris, G., Nurrochmat, N.A., Parry, J., Pérez-Rodríguez, F., Poljanec, A., Popa, B., Sedmák, R., Sinani, A., Sivrikaya, F., Štěrbová, M., Stupar, V., Synek, M., Talarczyk, A., Talpa, N., Tarčak, S., Thiel, M., Tuček, J., Uçar, Z., Vacik, H., Valbuena, R., Vinogradovs, I., Blagojević, B., Eriksson, O., Hiltner, U., Kašpar, J. (2025). Investigation of data for decision-support in forest-related natural resources management – with a focus on spatial data on European and national level. Deliverable 1.1. of Working Group 1, COST Action Integrated DSS for delivery of ecosystem services based on EU forest policies (DSS4ES).





Table of Contents

Abb	reviations	. 4
1.	Summary of DSS4ES (partially taken from the memorandum of understanding - MoU)	. 5
2.	Description of the Working Group (WG) 1 "Data and Knowledge"	. 5
3.	Description of the Deliverable (D) 1.1	. 6
4.	Process of data collection and selection	. 6
5.	Overview of spatial data on EU- and global level	. 7
6.	Overview of spatial data on the national level per country	10
7.	Discussion of the findings and data / knowledge gaps	16
8.	Recommendations	18
9.	Next steps	20
Refe	rences	20
Ann	ex 1: Collection of links in Miro board from the online meeting in March 2024	23
Ann	ex 2: Table of spatial data on EU- and global level	24
Ann	ex 3: Guideline and template of country reports	25
Ann	ex 4: Generic terms and terminologies that were used in the country reports	27
Ann	ex 5: Country Reports	28





Abbreviations

CICES	Common International Classification of Ecosystem Services
D	Deliverable
DSS	Decision support systems
DSS4ES	Integrated DSS for delivery of ecosystem services based on EU forest policies
ENFIN	European National Forest Inventory Network
EU	European Union
FAO	Food and Agriculture Organization of the United Nations
GIS	Geographic Information System
IPBES	Intergovernmental Science-Policy Platform on Biodiversity and Ecosystem Services
Lidar	Light Detection and Ranging
MoU	Memorandum of Understanding
NCPs	Nature's Contributions to People
NFI	National Forest Inventory
NGO	Non-Governmental Organization
NUTS	Nomenclature of Territorial Units for Statistics

WG Working Group



1. Summary of DSS4ES (partially taken from the memorandum of understanding - MoU)

Forests are a significant part of the surrounding landscape, and every management decision in the forest also affects the landscape, and vice versa. Management decisions in the surrounding landscape also affect the forests. Thus, a framework of integrated decision support systems (DSS) is needed to appropriately address all objectives of sustainable forest management in the landscape by linking all mutual relations between forests and the surrounding landscape. Such an integrated DSS framework will require the consideration of information and approaches from different rural and land-use activities and sectors. In this context, juxtaposition and integration of the knowledge from DSS (developed for farming, animal husbandry, forestry, ecosystem management, etc.) will be an excellent starting point for advancing toward an integrated system for sustainable assessing the provision of ecosystem service at landscape scale, including provision of resources for bio-based economic activities, protection and regulation, or cultural services. The main aim of this action is to establish a research network to facilitate the conceptualization and development of new methodological approaches in DSS, including important relationships between forests and landscapes. The emphasis is on screening, evaluating, and proposing existing and future tools to support holistic planning approaches to increase sustainable forest management, considering various ecosystem services and products addressing the associated risks and uncertainties.

2. Description of the Working Group (WG) 1 "Data and Knowledge"

The WG "Data and Knowledge" focuses on utilizing data sources, expert knowledge, empirical data, national forest inventories (NFIs), remote sensing data, and big data for quantifying ecosystem services as an important input for model-driven or data-driven DSS. The work will result in reports on data types, data sources, data quality, verification and validation of data, and knowledge to assist the overall system design of DSS, quality control, integration, sharing, and use in the planning process. It will deal with the data structure and architecture to build a spatial database system. It will address innovative approaches for data extraction from forest inventory/NFI, the use of monitoring systems such as remote sensing, as well as traditional knowledge sources (e.g., project results and scientific publications). Therefore, this task defines and documents data resources necessary for other working groups. This description has been taken from the DSS4ES MoU.

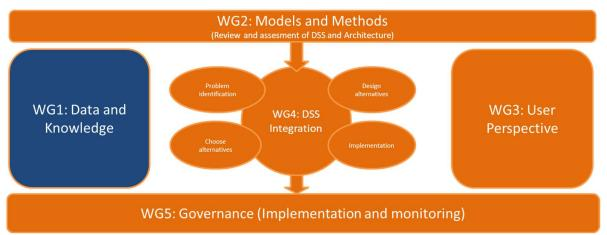


Figure 1: The blue colour shows the Working Group (WG) 1 "Data and Knowledge" in the WG framework of DSS4ES.





WG1 has just recently started to consolidate the tasks and related responsibilities to accomplish the defined objectives. The Email list was created on 26th June 2024. WG1 has 97 members from 25 European countries – and one member from Morocco and Jordan, respectively (status of July 2024, when this task was started). Of the total WG1 members, 75 members are from Inclusiveness Target Countries (~ 77%), 48 are young researchers (~ 49%), and 29 are female members (~ 30%). The share of female WG1 members could therefore be improved.

3. Description of the Deliverable (D) 1.1

The task related to the first deliverable in WG1 was to investigate existing EU-wide digital (especially spatial) technologies for forest / landscape inventorying and monitoring, with special emphasis to those data and datasets that can be used or are already used in combination with DSS to support natural resources management in the context of forestry. In order to feasibly fulfil the task in a given time frame, we have started to collect information of spatial data related to forests on the EU level, as well as country-specific data on the national level per WG1 member country. Section 4 describes the data collection process.

Please note that it is not the primary aim of this deliverable (and also not the aim of WG 1) to technically harmonize all available forest-related data on the national level because there is already a European initiative to harmonize National Forest Inventories – the European National Forest Inventory Network (ENFIN). EINFIN is a platform to improve the data comparability of forest information across European countries. ENFIN suggests a large-scale monitoring system at the European scale (ENFIN 2024). Of the 27 EU member countries, 23 have a National Forest Inventory (NFI; ENFIN 2021). Scientifically published attempts at harmonization are, e.g., related to stem volume (Gschwantner et al., 2019) and stock growth (Gschwantner et al., 2022) – therefore, wood/timber production as the most relevant provisioning ecosystem services – but also related to biodiversity information of main forest types and tree species groups (Gschwantner et al., 2024). We will enrich this overview of forest-related information by adding data on more ecosystem services. In addition, ENFIN focuses on national forest inventories, but we also try to explore other national spatial data sources.

4. Process of data collection and selection

We followed a step-wise approach to finally create a common data categorization. In our first DSS4ES meeting, conducted online on 6 March 2024, links to databases in the context of DSS4ES provided by meeting participants were collected in Miro Board (Annex 1), an interactive online tool. In total, 42 sticky notes with comments and links were provided. The WG 1 leader conducted a preliminary sorting into categories, e.g., product name, frequency, resolution of data, in an Excel table. The preliminary sorting of categories was presented and discussed in the DSS4ES meeting in Prague on 13 June 2024. All meeting participants were divided into four groups and worked on specific but different cases of DSS in the context of forest and ecosystem services. The feedback was collected, and the list of categories was adapted. The final list of categories is shown in Table 1. On 11 July 2024, the template with the categories and the guideline (Annex 2) on how to fill the country-specific report of available / accessible forest-related spatial data on a national level was sent to the WG1 members. The deadline for country report submissions was 10 September 2024. For new members, there has been an





extension of the deadline to 10 October, and there was also time to improve the submitted reports after the hybrid meeting on 12 September 2024 in Zurich.

Table 1: Overview of finally selected categories to describe the metadata for the data sets and their definitions.

Definition
Common name of data (or short version) according to the website, e.g. Copernicus Land Monitoring Service
It is the institution which creates /provides the data, e.g., Copernicus
E.g., Global Forest Map
Short and precise description of the data
E.g., raster-classified, continuous, vector data
Primarily on a national level (if not available, second, on a province or district level)
E.g., 25m, 100 m, points every 2 km etc.
E.g., annually, periodically
For which years data are available, e.g., 2015, 2023
E.g., sensor: TanDEM-X, Sentinel -2; database: Land Cover Characteristics database (GLCC) from AVHRR
E.g., classes: canopy cover > 90%, canopy cover 10-90%; forest cover, tree density; closed forest, open forest, woodland
Please enter here the underlying land use / forest definition of the data / product, e.g. FAO forest definition
You can enter the ecosystem services for which the specific data can be potentially used (for an ecosystem services analysis) or is already used, e.g., biomass, recreation, water infiltration
The map accuracy from the point of view of the map maker (the producer), e.g., 72% - 89%
Restricted (by registration only, by payment only), no access, open access
Link to the Website/download
Any comment you want to make related to data in the specific row

5. Overview of spatial data on EU- and global level

Spatial forest-related data on EU and global levels based on remote sensing have been collected in addition to national data to get an overview of comparable information for DSS at different levels. Remote sensing data are often available in shorter temporal frequencies than national forest inventories/field data collections but often have a lower spatial resolution (ENFIN, 2021).

The collection of data on forests on global and European levels has proved fruitful, and the search has not yet exhausted all available datasets. So far, 47 datasets have been collected, with mainly forest datasets and a preliminary search for databases on soil and climate data (Table 2). The complete list with website links is provided in Annex 3. Criteria for this list were:





1) spatial data (excluding statistical data, e.g., providing figures for countries in the form of a table),

2) forest- and/or forest-ecosystem-services-related data, and

3) with spatial extension to the EU.

Due to the large selection of datasets with global and European extent, national datasets were largely ignored in this collection but included in the national country reports (Section 6).

Of the 47 datasets, 18 datasets were on the EU level (the remaining on the global level). On the EUand global levels, mainly raster data were found with the most common spatial resolution of 30 meters, but ranging from 10 meters up to 25 kilometers. Thematically, most of the datasets listed represent forest/tree cover density. In addition, there are data available on forest extent, greenhouse gas flux, classified forest loss, wildfires, canopy height, biomass, forest habitat pattern characterization, forest productivity, forest types, and leaf types. Many datasets have been listed in data catalogues and collections. Therefore, some datasets are closely related because they are based on the same source material or methods and represent similar topics.

Numerous land cover data are suitable for monitoring or assessing various ecosystem services (Table 2). Regarding ecosystem services, the currently collected datasets are mainly suitable for provisioning (timber/biomass provision, habitat provision) and regulating ecosystem services (carbon sequestration) due to the focus of data on carbon (NPP, biomass, etc.). Currently, 13 datasets (approx. 27%) are suitable for (broadly speaking) biodiversity analyses. However, the resolution is partially insufficient to make precise statements about biodiversity. The same applies, e.g., to the ecosystem service pollination. Fewer data have been available on cultural ecosystem services, which could be related to cultural values being difficult to quantify (Jones et al., 2022) and often have multidimensional aspects that could require more time and financial resources to assess their importance and value.

Ecosystem Services Section	Ecosystem Service	CICES V5.1 Equivalent	Proxy Indicator / Data	Allocation (ID) of the data set according to the ID in Annex 2		
			Tree Cover Density	2,9,33,36		
			Diameter at Breast-height	23		
			Net Primary Productivity	22		
	Biomass (Energy, Food, Material)	1.1.X.X	Forest Cover	9, 10,30,36,46		
			Canopy height	1		
			Forest Restoration Potential	38,42,43		
Provision			Above Ground Biomass	7,17,44		
			Land Cover	5,6,12,14,27,28,29		
			Wood Production	25		
	Water (drinking,		Land Cover	5,6,12,14,27,28,29		
	hydropower)	4.1.X.X	Land Cover Change	12,14, 31		
		2222	Land Cover	5,6,12,14,27,28,29		
	Habitat	2.2.2.3	Tree Cover Density	2,9,30, 33,36		

Table 2: Overview of the collected datasets on EU- and global levels potentially for ecosystem services analyses. NOTE: The Classification is based on CICES V5.2 (Common International Classification of Ecosystem Services; Haines-Young and Potschin, 2010) and the definition of Nature's Contributions to People by Díaz et al. (2015, 2018).





			Forest Cover (loss)	9,10,36,46	
			Forest Restoration Potential	38,42,43	
			Canopy height	1	
			Tree Cover loss	13,32	
			ForestClim	24	
			Vertical Vegetation Profile	11	
			Forest Type/ Leaf Type	3,4	
			Human pressure	40,45	
			Landscape Metrics (e.g., connectivity, fragmentation)	19,21	
			Tree Cover Loss	13,32	
	Pest and Disease	2.2.3.X	Forest Condition	39,47	
			Land Cover Change	12,14, 31	
			Tree Cover Loss	13,15,20,32,34,35	
			Landscape Metrics (e.g., connectivity, fragmentation)	19,21	
			Land Cover change	10,12,14, 31	
	Extreme events	2.2.1.X	Vertical Vegetation Profile	11	
	(Erosion, Flood, Fire, Urban heat island)		Wildfires	15,20,35	
	Orban neat Island)		Tree species	8	
			Urban tree cover	26	
			Forest Condition	39,47	
			Climate Data	24	
		2.2.2.X	Vertical Vegetation Profile	11	
	Pollination & seed		Tree species	8	
Regulation	dispersal		Land Cover	5,6,12,14,27,28,29	
			Climate Data	24	
			Net Primary Productivity	22	
	Climate (Carbon seq.)		Forest Restoration Potential	38,42,43	
	and air quality	2.2.6.X	Potential Forest Cover	37,41	
			Above Ground Biomass	7,17,44	
			Greenhouse Gases	16,18	
			Forest Type/ Leaf Type	3,4	
			Vertical Vegetation Profile	11	
	Biodiversity (genetic	1.2.X.X	Human pressure	40,45	
	material)		Land cover	5,6,12,14,27,28,29	
			Species/ Leaf type	4,8	
			Human pressure	40,45	
	Soil formation	2.2.4.X	Land Cover	5,6,12,14,27,28,29	
			ForestClim	24	
	Outdoor activities	3.1.X.X	Tree Cover loss	10,13,32	
Cultural	Symbolic values	3.2.X.X	Biodiversity (e.g., tree species)	8	





6. Overview of spatial data on the national level per country

Of the 25 European countries' representatives in WG1, reports of 18 countries (72 % of the WG1 member countries) were submitted. In total, 232 items of dataset information were submitted. All country reports are shown in Annex 5. The spatial coverage across Europe is balanced (Figure 2). The highest number of collected datasets was provided by Serbia, with 33 datasets presenting national and provincial levels. The highest number of datasets on the national level was provided by Turkey with 29 datasets (Figure 3). On the other hand, only 7 datasets of those provided by Turkey were freely accessible (Figure 4) - at least where open access was clearly mentioned. Similarly, for Serbia where only 2 of the 33 datasets might be open access. In many cases, the type of permission needs to be figured out when actually accessing the data. The highest amount of open-access data was provided by Germany, with 20 datasets, followed by Austria (19) and Poland (17). The dataset types per country were mainly available as vector data (Figures 5 and 6), while on EU- and global level, mainly raster data were found (see Annex 2). No vector data were identified in the provided dataset for Albania and Czechia. In addition to vector and raster data, spatial point data, statistical data and text data were submitted. The spatial resolution of the vector data was up to 1:250,000 (the maximum among all countries). The raster data varied between 1 to 1000 meters (Table 3). The range of years of data collection was updated to 2024 in 10 countries (40% of the WG1 member countries). The oldest dataset was provided by Slovakia from the year 1764 for a text document of the Forest Management Plan (Table 3). The type of forest definition used is not clear among and within the countries and varies per dataset (Figure 7), even though the forest definition according to the FAO Forest Resources Assessment (FAO 2018) was used most often. This fact also has consequences for recording spatial coverage of the land use type "forest". Furthermore, there could have been gaps in understanding and knowledge about forest definitions used in the datasets while filling the table of the country report by the WG1 members. The number of potentially measurable ecosystem services was highest for regulating ecosystem services, especially for Serbia and Germany (Figure 8). For example, carbon sequestration, climate regulation, soil conservation, and water regulation were mentioned here. Timber production was, of course, the most often mentioned provisioning ecosystem service. Similar to the datasets on the EU level, cultural ecosystem services were less often mentioned – however, at least in 8 countries (32% of the WG1 member countries). Other potential topics were mentioned concerning ecosystem services but not sorted into CICES categories, e.g., ecosystem resilience, sustainable management, regeneration, and conservation. A new emerging ecosystem services concept and, therefore, also a new classification system is the concept of Nature's Contributions to People (NCPs; Díaz et al. 2015, 2018). NCPs are similar to ecosystem services but follow the classification of the Intergovernmental Science-Policy Platform on Biodiversity and Ecosystem Services (IPBES). Due to this trend, we also analyzed the ecosystem services provided by the countries according to NCPs. Here, mainly ecosystem services provided by Portugal, Germany, and Serbia could also be measured with the NCP concept.





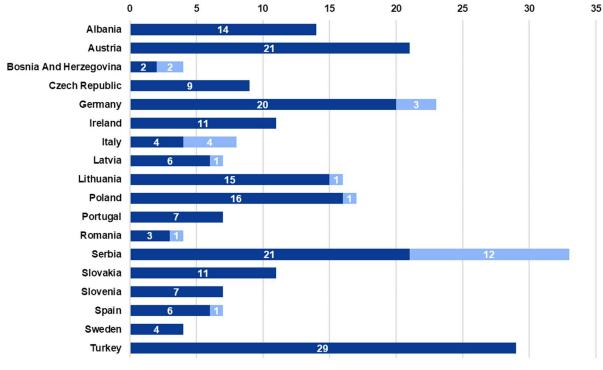




Figure 2: Member countries of working group (WG) 1 (brown) and member countries of WG 1 who submitted a country report (green). All country reports are provided in Annex 5.







National level Other

Figure 3: Datasets collected on national and other levels within the respective country. The countries are alphabetically sorted.

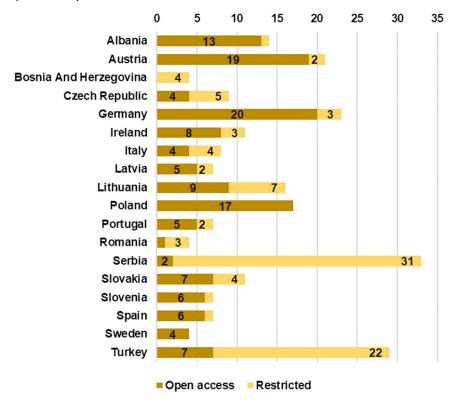


Figure 4: Number of open access data per country. The countries are alphabetically sorted. Please take a look at Annex 4 for an overview of other terminologies used and the finally chosen generic terms. The total number of open access data: 118.





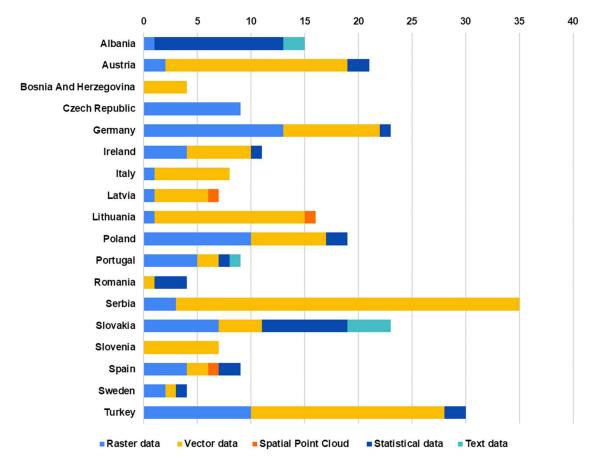


Figure 5: Dataset types per country. The countries are alphabetically sorted. Please look at Annex 4 for an overview of the other terminologies used and the finally chosen generic terms.

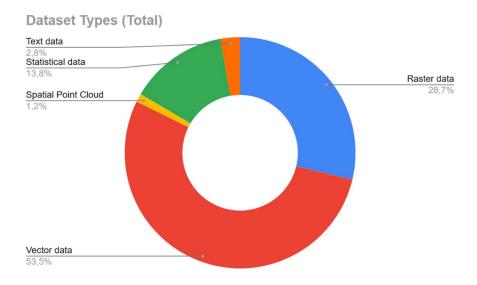


Figure 6: Dataset types in total. Please look at Annex 4 for an overview of the other terminologies used and the finally chosen generic terms.





Table 3: Overview of the ranges of the years of data collection, the spatial resolution of the raster data or scale of vector data and the frequency of data collection per country. The countries are alphabetically sorted. Please look at Annex 4 for an overview of the other terminologies used and the finally chosen generic terms.

Country	Years of collect		Spatial re (Raste		-	resolution [scale 1: x]	Frequency of	data collection	
	Earliest	Latest	Highest	Lowest	Highest	Lowest	Shortest	Longest	
Albania	1998	2023	-	-	-	-	Annually	Decadal	
Austria	1987	2024	-	-	10	50000	Daily	Decadal	
Bosnia and Herzegovina	1960	2009	-	-	25000	200000	Decadal	Decadal	
Czech Republic	1999	2023	500	500	-	-	Annually	Every 12 years	
Germany	1987	2024	1	100	10000	200000	Monthly	Decadal	
Ireland	2006	2022	50	50	1000	250000	Every 5 years	Every 5 years	
Italy	2009	2023	10	10	1000	25000	N/A	N/A	
Latvia	1991	2024	10	10	2000	10000	Every 6 years	Annually	
Lithuania	1950	2023	-	-	5000	50000	Decadal	Decadal	
Poland	1978	2024	1	100	-	-	Annually	Every 30 years	
Portugal	1980	2023	10	250	-	-	Daily	Decadal	
Romania	2008	2024	-	-	50000	50000	Every 5 years	Decadal	
Serbia	1950	2024	10	1000	1000	50000	Daily	Decadal	
Slovakia	1764	2023	15	15	-	-	Monthly	Decadal	
Slovenia	1970	2024	-	-	2000	25000	Annually	Annually	
Spain	2008	2024	20	20	25000	25000	Every 8 years	Decadal	
Sweden	1923	2024	10	10	-	-	Daily	Annually	
Turkey	1963	2024	5	100	20000	25000	Every 2 days	Decadal	





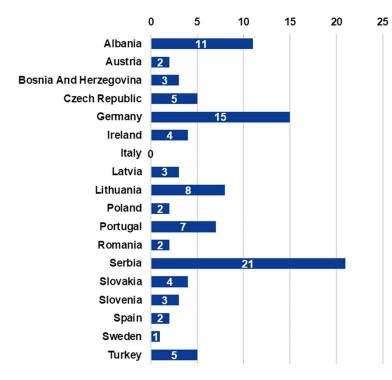


Figure 7: Amount of forest definitions used / provided per country. The countries are alphabetically sorted.

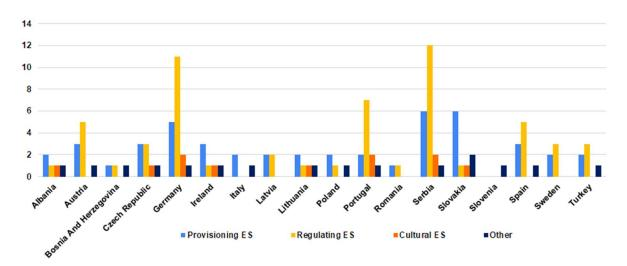


Figure 8: Number of potentially measurable Ecosystem Services (ES). The Ecosystem Services Classification is based on CICES V5.2 (The Common International Classification of Ecosystem Goods and Services; Haines-Young and Potschin, 2010). Providing CICES codes for Slovenia were not possible because the ecosystem services were described too generally or not at all. The countries are alphabetically sorted. Other = Ecosystem resilience, sustainable management, land use planning, growth form, regeneration, conservation and protective forests.





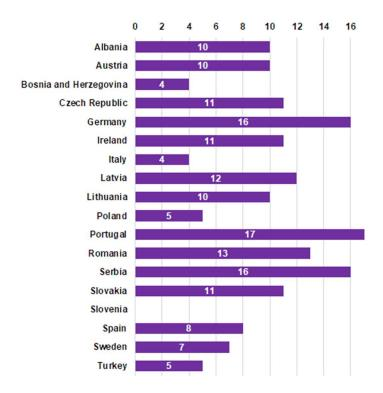


Figure 9: Number of potentially measurable Nature's Contributions to People (NCPs; Díaz et al. 2015, 2018). NCPs are similar to ecosystem services but follow the classification of the Intergovernmental Science-Policy Platform on Biodiversity and Ecosystem Services (IPBES). There exist 17 classes of NCPs. Providing NCPs for Slovenia were not possible because they were described too generally or not at all. The countries are alphabetically sorted.

7. Discussion of the findings and data / knowledge gaps

At the EU level, it is known that national forest inventories vary between countries by forest definition, data gathering methods, years, and resolution. Our data collection also confirms this finding (e.g., see Figure 7). Regarding data collection methods, the methods of analyzing forest area and usable biomass for wood supply differ between countries (Alberdi et al., 2020). There are attempts to harmonize forest data on the EU level, e.g., see Alberdi et al. (2020), Gschwantner et al. (2022), and Avitabile et al. (2024). However, in these "harmonization processes", information gets lost on the EU level due to the attempt to find the least common denominator. For example, European NFIs use different threshold values for tree volume estimation, and during harmonization efforts diameter thresholds had to be agreed upon, despite some countries using smaller or no thresholds for certain tree parts (Gschwantner et al., 2019). Additionally, Avitabile et al. (2024) report that smaller-scale geographic units were harmonized into the Nomenclature of Territorial Units for Statistics (NUTS) classification system.

Even though in this report we focused on a national level, we could identify a few common data gaps and knowledge gaps among the countries. For some countries, e.g., Serbia, Albania, Bosnia and Herzegovina, **data accessibility** is the most limiting factor of forest- and DSS-related information. In addition, **data quality and its assessment** are lacking for some countries even though this was not the case for Slovakia and Germany, among others. An orientation for data quality is, among others, information about data accuracy, producer accuracy, and other accuracy / uncertainty analyses. However, for many datasets on a national level, no information about the accuracy has been provided



– compared to the EU-wide datasets. And no data accuracy can be detected for locally collected data, i.e., field data. In the case of Romania and Latvia, the main important aspect is **data reliability**. For example, Romania has no centralized mechanism for data storage and exchange at the national level. Various types of data are collected in Romania by multiple institutions, e.g., the National Institute of Statistics provides a certain type of data coming from official reports, but the NFI provides a systematic type of data that covers all of Romania, which is considered as forest. To this matter, various national and international bodies do not know what source is reliable, so they tend to either make a mean value or choose whatever fits best (e.g., Eurostat uses NFI, but in various research articles or reports, data from National Institute of Statistics are preferred).

In addition, forest inventory data may **not be updated regularly** due to personnel or financial constraints or a different policy focus. For some countries, e.g., Italy, Ireland, and Turkey, a major problem is the **inconsistency and irregularity of data updates**, which complicates regular monitoring. As in the case of Italy, data updates are typically project-dependent and not conducted regularly. This makes it challenging to carry out detailed spatio-temporal analyses, especially for long-term studies or studies requiring continuous data over time. These gaps are particularly evident in the specialized data from the NFI and Forest Carbon Pools of Italy, where the mapping is incomplete and often requires direct and local contact with data.

Data is often lacking about **biodiversity** (whether it is habitat diversity or species diversity), e.g., in the case of Bosnia and Herzegovina but also for Germany, among others. For example, for Germany, Portugal, and Poland, the spatial resolution is not yet resolved enough to make precise statements about biodiversity or pollination. Or data are spatially scattered. Furthermore, as in the case of Bosnia and Herzegovina, spatial data about non-forested areas eligible or suitable for reforestation is missing.

As for **ecosystem services**, it was interesting to see that many different regulating ecosystem services can be potentially identified by our collected country datasets (Figure 8), even though this finding does not mean that regulating ecosystem services are easy to measure or monitor. In general, the complexity of quantifying different ecosystem functions and services requires larger datasets, considering overlaps between the various sectors. The lack of a common data-sharing policy between most institutions and sectors complicates data exchange and use.

In general, **cultural ecosystem services** can be investigated less with the currently collected national and international data than provisioning and regulating ecosystem services. However, according to the EU Commission¹, key forest ecosystem services that are presently under pressure are biomass provision (wood and non-wood), carbon sequestration, habitat for biodiversity, water filtering and cycling, soil protection, and nutrient cycling, which are also provisioning and regulating ecosystem services and not cultural ecosystem services. Even though land productivity may be easier to assess than cultural ecosystem services, data for local productivity might be assessed only on the dominant tree cover and not explicitly based on soil or geological characteristics (as exemplified for Turkey). In general (not only related to cultural ecosystem services), data collection efforts for forest management may **lack engagement with local communities** and stakeholders. This can result in gaps in understanding local ecological knowledge and the socio-economic factors influencing land use

¹ Presentation by Adrián Tišťan, Land Use and Management Unit, European Commission, 8th Feb. 2024, COST Connect Meeting in Brussels.





decisions and assessing ecosystem services. The EU-funded project "Distributed, Integrated and Harmonized Forest Information for Bioeconomy Outlooks" (DIABOLO) surveyed social and recreational data in European NFIs. While 31 out of 35 countries answered their questionnaire, they used some sort of specific social or recreational variable or a variable relevant to social and recreational use. Almost all participating countries did not integrate the data into reporting or secondary analysis because the collected social data was only recently added to the inventory, except Switzerland. Only a few European countries collected detailed information about the social and recreational use of forests or other variables relevant to this topic (Atkinson et al., 2020).

In this context, indicators are often understood as proxies for estimating ecosystem services as they capture some physical elements of ecosystems that can be relatively easily quantified with available methods and tools to monitor and assess the provision of those services. Many European countries use different sets of indicators to estimate the quality and quantity of ecosystem services at a national level. However, in a recent literature review of indicators to measure ecosystem services according to the CICES (v5.1) classification system, it was analyzed which of the 85 indicators could be derived from remotely sensed (RS) data (Grima et al., 2023). Only a minority of the indicators (6) could be directly derived from RS data. In contrast, most indicators (46) could be derived indirectly by using additional information or modelling, and 33 indicators were not derivable from RS data. Therefore, it can be assumed that the purpose of the indicator strongly influences the potential of an indicator to be derived from RS data and whether it is meant to represent the relevant structure, function, service, benefit, or value of an ecosystem service. So, even when the data and information are available on a national level, linking them to an appropriate indicator set that can be used for decision support systems is still challenging.

8. Recommendations

Data accessibility and quality for forest- and ecosystem services-related DSS need to be improved in most of the countries. The challenge is, for instance, developing applications for automatized stand mapping, improving the methodology for mapping forest ecosystem services and related functions, integrating remote sensing techniques to improve data quality and increase control of forests and forest management. Efforts to harmonize methods and data needs, would allow a more cost-effective implementation throughout all member countries and getting more control on the challenges related to data diversity and quality (Camaretta et al., 2020). In most countries, a transition to more digital elements (e.g., digital callipers, digital vertexes, drones, and smartphones with LiDAR and augmented reality) and office equipment (e.g., powerful computers, servers, and software) should be implemented in combination with an upgraded spatial information system to provide support for the most demanding spatial analyses, planning, and implementation of forest management with the main task of simplification, optimization, and upgrade (Gollob et al., 2021; Torresan et al., 2017). For forest owners and other stakeholders, this will lead to a more efficient and streamlined service, enhanced by increased data availability, reduced bureaucracy, and quicker, clearer access to information regarding forest and forest management. Installing new applications will provide forest owners and managers with enhanced insights into the history of forest development and management, along with tools that facilitate participatory decision-making.





Biodiversity information is more often collected for protected forest areas, while data collected outside protected areas tend to focus more on forest cover and timber production, with insufficient attention given to biodiversity conservation (even though some traditional forest attributes can be used for that purpose) and the social dimensions of ecosystem services. **Integrating more diverse indicators,** such as community well-being and cultural values, would provide a more holistic view of ecosystem service dynamics (Torralba et al., 2020). Detailed **national assessments should be conducted or improved that quantify various ecosystem services** provided by forests, e.g., carbon sequestration, biodiversity, and recreational value. This could involve establishing a standardized framework for measuring these services across different forest types, enabling more robust comparisons and evaluations. Remote sensing and GIS technologies should be used to gather more precise data on forest health, biomass, and changes over time. However, identifying synergies between the different data sources and their interoperability might be challenging (Grima et al., 2023).

Develop a **systematic approach on the national level to monitor and evaluate the effectiveness of forest-related management for different ecosystem services**. This could include establishing performance indicators and regular reporting mechanisms that provide feedback on policy outcomes at local levels. Foster collaboration among stakeholders, including government agencies, local communities, and non-governmental organizations (NGOs), to ensure that the policies are effectively implemented and adapted to meet the needs of diverse forest users.

Establish and support initiatives for data collection that follow specific standards (described above) at local and regional levels to inform the national level, allowing for a more nuanced understanding of forest conditions and management practices. Local inventories and community-based monitoring programs can help to capture variations that national data may overlook. Provide training and resources to local stakeholders and organizations on data collection methodologies (e.g., citizen science) and on communicating the importance of local assessments. This will empower communities to contribute to data gathering and improve local forest management practices (Tiebel et al., 2021; Piras et al., 2021). Although citizen science may not be a valuable strategy for every research and sometimes lacks correct data format and data quality, it can be beneficial as it possibly improves the acceptance of implementing the scientific outcome, integrating society in research and giving participants a chance to contribute and learn (Pettibone et al., 2016). Handbooks and guidelines exist that support the decision whether to use citizen science in specific cases and help to integrate citizen science into research (Pocock et al., 2014; Pettibone et al., 2016). For forest-related research, citizen science has already shown successful implementation cases that guide forest management decisions (Mair et al., 2016; de Groot et al., 2023).

Finally, establishing a **centralized online portal** – at least at the national level as a data unit – where all spatial data can be easily accessed and downloaded will facilitate broader usage by researchers, policymakers, and stakeholders. Following data collection standards, data should be regularly updated. In addition, expanding the database to include socio-economic data, information about land use change, and community-based forestry information will enrich the analysis of ecosystem services. Current national online portals often include forest data only as a subtopic – as in the cases of, for example, Austria, Ireland, Slovenia, Czechia, and Estonia, with only a few forest-related datasets. And in the case of Serbia, not all data in the centralized online portal is downloadable. In Germany, forest





data is structured according to federal states ("Bundesländer"). Turkey provides open access to national forest statistics, and the most comprehensive portal can be found in Poland, which provides forest-related digital maps, statistics, and publications.

9. Next steps

The global and national data tables could be complemented by a column for which specific DSS models and respective collected data are suitable (collaboration with DSS4ES WG 2 and WG 4), but we need to figure out if this approach is feasible. We should focus more on those datasets that can be used or are already used in combination with DSS. Together with the other WGs, we will develop concepts for interfaces for linking new data sources to DSS. More country reports could enlarge data sets, and the currently submitted reports can be refined. A collection of local/regional level data per country and more project-related data could be added – if needed – to bring forward the process in DSS4ES. We will now focus more in-depth on the specific ecosystem services that can be analyzed and assessed by the different datasets and models. We will further explore the usage of the IPBES classification of NCPs instead of or in addition to the CICES classification for ecosystem services. Furthermore, we will collect information/data specifically on the Internet of Things and Big Data for landscape management in the context of DSS4ES. The Internet of Things enables the communication and exchange of data in realtime, e.g. Live cameras (such as EarthCam), streaming webcams of species and landscape monitoring that could be used for DSS. Other innovative approaches for data extraction from forest-related ecosystems could be screened in a literature review with a distinction between early-stage research prototypes and fully commercialized solutions and across different European countries. In addition, we will further exchange with the working groups of stakeholders (WG 3) and governance (WG 5) in order to link data with the needs of potential users, policymakers and managers. We will also be attentive to check further activities and outputs of ENFIN, forest-related EU projects, and COST Action projects.

References

Alberdi, I., Bender, S., Riedel, T., Avitable, V., Boriaud, O., Bosela, M., Camia, A., Cañellas, I., Rego, F.C., Fischer, C. and Freudenschuß, A., 2020. Assessing forest availability for wood supply in Europe. *Forest policy and economics*, *111*, p.102032.

Atkinson, M.A., Edwards, D.M., Jensen, F.S., van der Jagt, A.P.N., Ditchburn, B.R., Sievänen, T. and Gasparini, P., 2020. Harmonising, improving and using social and recreational data in National Forest Inventories across Europe. Annals of Forest Science 77, 76. https://doi.org/10.1007/s13595-020-00952-2

Avitabile, V., Pilli, R., Migliavacca, M., Duveiller, G., Camia, A., Blujdea, V., Adolt, R., Alberdi, I., Barreiro, S., Bender, S. and Borota, D., 2024. Harmonised statistics and maps of forest biomass and increment in Europe. Scientific data, 11(1), p.274.

Camarretta, N., Harrison, P. A., Bailey, T., Potts, B., Lucieer, A., Davidson, N., & Hunt, M., 2020. Monitoring forest structure to guide adaptive management of forest restoration: a review of remote sensing approaches. New Forests, 51(4), 573-596.





de Groot, M., Pocock, M.J.O., Bonte, J., Fernandez-Conradi, P., and Valdés-Correcher, E., 2023. Citizen Science and Monitoring Forest Pests: a Beneficial Alliance? Curr Forestry Rep 9, pp.15-32. https://doi.org/10.1007/s40725-022-00176-9

Díaz, S., Demissew, S., Carabias, J., Joly, C., Lonsdale, M., Ash, N., Larigauderie, A., Adhikari, J.R., Arico, S., Báldi, A. and Bartuska, A., 2015. The IPBES Conceptual Framework—connecting nature and people. Current opinion in environmental sustainability, 14, pp.1-16. https://doi.org/10.1016/j.cosust.2014.11.002

Díaz, S., Pascual, U., Stenseke, M., Martín-López, B., Watson, R.T., Molnár, Z., Hill, R., Chan, K.M., Baste, I.A., Brauman, K.A. and Polasky, S., 2018. Assessing nature's contributions to people. Science, 359(6373), pp.270-272. https://doi.org/10.1126/science.aap8826

Díaz, S., Demissew, S., Carabias, J., Joly, C., Lonsdale, M., Ash, N., Larigauderie, A., Adhikari, J.R., Arico, S., Báldi, A. and Bartuska, A., 2015. The IPBES Conceptual Framework—connecting nature and people. Current opinion in environmental sustainability, 14, pp.1-16.

ENFIN, 2024. Homepage of the European National Forest Inventory Network (ENFIN) http://www.enfin.info/index.php

ENFIN, 2021. How ENFIN envisions a European System for Forest Monitoring. Discussion Paper, European National Forest Inventory Network (ENFIN), Vienna.

FAO, 2018. Global Forest Resources Assessment (FRA) Working Paper 188. Terms and Definitions, FRA 2020. Food and Agriculture Organization of the United Nations (FAO). Rome, Italy.

Gollob, C., Ritter, T., Kraßnitzer, R., Tockner, A., and Nothdurft, A., 2021. Measurement of Forest Inventory Parameters with Apple iPad Pro and Integrated LiDAR Technology. Remote. Sens., 13, 3129. https://doi.org/10.3390/rs13163129

Grima, N. Jutras-Perreault, M.C., Gobakken, T., Ørka, H.O., and Vacik, H., 2023. Systematic review for a set of indicators supporting the Common International Classification of Ecosystem Services, Ecological Indicators, 147, 109978. https://doi.org/10.1016/j.ecolind.2023.109978

Gschwantner, T., Alberdi, I., Balázs, A., Bauwens, S., Bender, S., Borota, D., Bosela, M., Bouriaud, O., Cañellas, I., Donis, J. and Freudenschuß, A., 2019. Harmonisation of stem volume estimates in European National Forest Inventories. Annals of forest science, 76, pp.1-23. https://doi.org/10.1007/s13595-019-0800-8

Gschwantner, T., Alberdi, I., Bauwens, S., Bender, S., Borota, D., Bosela, M., Bouriaud, O., Breidenbach, J., Donis, J., Fischer, C. and Gasparini, P., 2022. Growing stock monitoring by European National Forest Inventories: Historical origins, current methods and harmonisation. Forest Ecology and Management, 505, p.119868.

Gschwantner, T., Riedel, T., Henning, L., Adame, P., Adolt, R., Aguirre, A., Alberdi, I., Avitabile, V.,
Cañellas, I., Di Cosmo, L., Fischer, C., Freudenschuß, A., Gasparini, P., Henttonen, H.M., Korhonen,
K.T., Kučera, M., Marin, G., Máslo, J., Mionskowski, M., Morneau, F., Mubareka, S., Neagu, S., Nilsson,
M., Pesty, B., Schadauer, K., Sroga, R., Talarczyk, A., and Westerlund, B., 2024. Improved large-area





forest increment information in Europe through harmonisation of National Forest Inventories. Forest Ecology and Management, 562, 121913. https://doi.org/10.1016/j.foreco.2024.121913

Haines-Young, R.H., and Potschin, M., 2010. Proposal for a common international classification of ecosystem goods and services (CICES) for integrated environmental and economic accounting. European Environment Agency. Available at: www.cices.eu.

Jones, L., Boeri, M., Christie, M., Durance, I., Evans, K.L., Fletcher, D., Harrison, L., Jorgensen, A., Masante, D., McGinlay, J. and Paterson, D.M., 2022. Can we model cultural ecosystem services, and are we measuring the right things? People and Nature, 4(1), pp.166-179.

Lawrence, A., Gatto, P., Bogataj, N., and Lidestav, G., 2020. Forests in common: Learning from diversity of community forest arrangements in Europe. Ambio, 50, 448 - 464. https://doi.org/10.1007/s13280-020-01377-x

Mair, L., Harrison, P. J., Jönsson, M., Löbel, S., Nordén, J., Siitonen, J., Lämås, T., Lundström, A. and Snäll, T., 2017. Evaluating citizen science data for forecasting species responses to national forest management. Ecology and Evolution, 7, pp.368-378. https://doi.org/10.1002/ece3.2601

Pettibone, L., Vohland, K., Bonn, A., Richter, A., Bauhus, W., Behrisch, B., Borcherding, R., Brandt, M., Bry, F., Dörler, D., Elbertse, I., Glöckler, F., Göbel, C., Hecker, S., Heigl, F., Herdick, M., Kiefer, S., Kluttig, T., Kühn, E., Kühn, K., Oswald, K., Röller, O., Schefels, C., Schierenberg, A., Scholz, W., Schumann, A., Sieber, A., Smolarski, R., Tochtermann, K., Wende, W., and Ziegler, D., 2016. Citizen science for all – a guide for citizen science practitioners. Bürger Schaffen Wissen (GEWISS) publication. Available online at www.buergerschaffenwissen.de

Piras, F., Venturi, M., Corrieri, F., Santoro, A., and Agnoletti, M., 2021. Forest Surface Changes and Cultural Values: The Forests of Tuscany (Italy) in the Last Century. Forests, 12, 531. https://doi.org/10.3390/F12050531

Pocock, M.J.O., Chapman, D.S., Sheppard, L.J., and Roy, H.E., 2014. Choosing and Using Citizen Science: a guide to when and how to use citizen science to monitor biodiversity and the environment. Centre for Ecology & Hydrology.

Tiebel, M., Mölder, A., and Plieninger, T., 2021. Conservation perspectives of small-scale private forest owners in Europe: A systematic review. Ambio. https://doi.org/10.1007/s13280-021-01615-w

Torralba, M., Lovrić, M., Roux, J., Budniok, M., Mulier, A., Winkel, G., and Plieninger, T., 2020. Examining the relevance of cultural ecosystem services in forest management in Europe. Ecology and Society, 25. https://doi.org/10.5751/es-11587-250302

Torresan, C., Berton, A., Carotenuto, F., Di Gennaro, S., Gioli, B., Matese, A., Miglietta, F., Vagnoli, C., Zaldei, A., and Wallace, L., 2017. Forestry applications of UAVs in Europe: a review. International Journal of Remote Sensing, 38, pp.2427-2447. https://doi.org/10.1080/01431161.2016.1252477






Annex 1: Collection of links in Miro board from the online meeting in March 2024

Which suitable (links to) data bases in the context of DSS4ES do you know?

Please also note down why they are relevant for DSS4ES.

Take a sticky note from the sideboard and write your comment on the sticky note.





Annex 2: Table of spatial data on EU- and global level. Please zoom in to read the details.

No. No. <th>Applies Applies Value Applies Value</th> <th></th>	Applies Applies Value	
Description Description <thdescription< th=""> <thdescription< th=""></thdescription<></thdescription<>	Another and a second seco	
	American Sector Sector Sector American Sector Sector American Sector Sector American Sector Sector American Sector Sector American Sector Sector American Sector Sector American Sector Sector American Sector Sector American Sector Sector American Se	
Norm Norm <th< td=""><td>Image: Section 1.1 Image: Section 1.1 Image:</td><td></td></th<>	Image: Section 1.1 Image:	
Norm Norm <th< td=""><td>ADD Sector Striker Inter ADD Sector Striker Inter</td><td></td></th<>	ADD Sector Striker Inter	
Normal Normal<	NL Notation Notation Notation	
<table-container> N</table-container>	Image: Section 1000 (Section 1000 (
Desc Desc <thdesc< th=""> Desc Desc <thd< td=""><td></td><td>Bits Bits <td< td=""></td<></td></thd<></thdesc<>		Bits Bits <td< td=""></td<>
Normal Normal<	Image: Section 2014/2014/2014/2014/2014/2014/2014/2014/	Bits Bits <td< td=""></td<>
Note Note <th< td=""><td>Mailed Fuge Top Mailed Fuge Top</td><td></td></th<>	Mailed Fuge Top	
Norm Norm <th< td=""><td>No. Schladfriger fog No. Schl</td><td></td></th<>	No. Schladfriger fog No. Schl	
Norm Norm <th< td=""><td>Bit Bit Bit Sector 2000 (Sector 2000 (Sect</td><td></td></th<>	Bit Bit Bit Sector 2000 (Sector 2000 (Sect	
Displane	Mathematical and an an and an an and an and an and an and an an	
Displane	Network Network American Section S	
Image: Property image:	Market State Market State<	Anter Adates. Anter
Image: Property image:	Markan Samana Saman Samana Samana Sama Samana Samana Saman Samana Samana Sama	Anter Adates. Anter
D Description Descripion <thdescription< th=""> <thdescri< td=""><td>The second sec</td><td>Anter Adates. Anter Adates. Anter</td></thdescri<></thdescription<>	The second sec	Anter Adates. Anter
2 1 1 2 1 2 1 2 1 2 1 2 1 1 2 1	Name Sector	Anter Adates. Anter
Normal Normal<	Mathematical Control Anti-Anti-Anti-Anti-Anti-Anti-Anti-Anti-	Anter Adates. Anter
Display Display <t< td=""><td>Image: Section 1 Image: Section 1<</td><td></td></t<>	Image: Section 1 Image: Section 1<	
Norm Norm <th< td=""><td>March Sec. Participation Participation Partipation<td></td></td></th<>	March Sec. Participation Participation Partipation <td></td>	
Norm Norm <th< td=""><td>Non-Strategy Non-Strategy Non-Straegy Non-Strategy Non-Strategy<!--</td--><td></td></td></th<>	Non-Strategy Non-Straegy Non-Strategy Non-Strategy </td <td></td>	
No. No. <td>Markov The second second</td> <td></td>	Markov The second	
Image: Section in the sectio	Bit State Bit State <t< td=""><td></td></t<>	
Image: state	Markanishing Markanishing	
Image: state	A Database Annu Constrainty of the State of the	
Image: state	and Republics	
Image: state	maximum maximum <t< td=""><td></td></t<>	
Image: state	Ne Marifields- ngle product sign and function (factors) (factors) product grand and factors) product factors) product factors) factors) Net	This //www.nature.com/wtoles/kE3538-000-0019- https://www.nature.com/wtoles/kE3538-000-0019- https://www.nature.com/wtoles/kE3538-000-0019-
 A Market M	And the start of the second se	High://www.nature.com/witcles/kit2558-020-00879- Milect "blatch maps of teening-field century Social Carbon fluers" (Hamic et al., 2021)
 A Market M	aurit fee	
No. Marging Data Page Station	self fee	
No. Marging Data Page Station	Linea	tips://www.sciencedirect.com/science/witche/ps/hit
Product Approxima Prof.	1	Hpc//www.sciencedirect.com/science/article/pa/12 Hott33333021453/vol320546/ pagooal for an integrated modeling Samework 1a characterise solutiat pattern" (Intregul et al., 2014)
Image: The state of t		
	KATURA Dee Mitter (/climate disconage eeu euroga eu/arger/eeu/or ecoc/clathe/breacturitty/Widfrei/Magterier	
9480380/166488740711564874071156487407	are.cd Nee https://Egibare.com/colections/forestburge_ga fungean_forest_fragmentation/6779500/5	er- Miljoc//ep.europa.eu/ee/publication-detal/- /publication/andetalk/=0815-1340-8021- Milac/field/121/Anguage-ee-%a approach for par-
12 space space general space	and, per	European monitoring of favel 6 spineritation" (Kog et 4., 2019) Hilps://www.recorringste.ret/publication/100611267
le best gener felere fe		Driver, Net, Primary, Production, Dataset, Sar, Surgera
		Morris, K., Heumann, M., Hosenauer, H., 2008a. Forest structures across Europe. Securities Data raunal 6, 17–28
Project and Project Separation Project Separa	56	Christe_Institute_Incomen_forest_christane_across pase_and_three
Jack High Jack High <t< td=""><td>saty he farm</td><td>High: //withereficiary activy com/dia/full/101111/gcls.1 High: High: //withereficiary active com/dia/full/101111/gcls.1</td></t<>	saty he farm	High: //withereficiary activy com/dia/full/101111/gcls.1 High: High: //withereficiary active com/dia/full/101111/gcls.1
	and her	
a Product Sector 1 - 1 - 1 - 1 - 1 - 1 - 1 - 1 - 1 - 1	https://datadryad.org/stach/datacet/doi 10.5010/drya ex007 check https://datacet.com/	d. The layer is derived through a spatial antersection of
a properties, increase in p		the 35m DLT and TCD layers with CLC 2018 and Impervisualitess Degree 2018.
	naray fee	City/ X13 files
at a class (b) bit (b) class (b) bit (b) <t< td=""><td>iewer/ Itee: http://cdc.clmate.copernicus.eu/odcapp@/dataset/ca lite-tand-cover/tata-farm</td><td>hocuracy assessment based on GLDBCDVER 2009 as reference data</td></t<>	iewer/ Itee: http://cdc.clmate.copernicus.eu/odcapp@/dataset/ca lite-tand-cover/tata-farm	hocuracy assessment based on GLDBCDVER 2009 as reference data
a normal processing of the second processin	tee: http://www.eta-	Offerent algorithm versions were used to generate
	en senare organization (Tangage er & basis 22), en senare organization (Tangage er & basis en Senare (Tangage er), en senare organization er (Tangage er), en senare organization (Tangage er), en senare organization er (Tangage er), en senare organization (Tangage er), en senare organization (Tangage er), en senare organization er (Tangage er), en senare organization (Tangage er), en senare organizatio	Different algorithm versions were used to generate the 2013 and 2015 WorkCover reaps. Consequently, infoldianges between the maps include both real changes in land cover and changes due to the algorithms used.
N Superformation 1 and A for With State and A for With The search WITH State A for WITH State A for State WITH State A for Sta	AP	accelulate via SEE
	egee/dataset/casing/took_ALCE_PALSAR_YEART_ Weblank	Free to use, for meanth just credit to JAXX required http://wath.jaxa.jp.len/data/jusikey/
Image: Control (Control (Contro(Control (Contro) (Control (Control (Control (Control (Control (Co	rtpc//durage.googleops.com/earthergmegartees- c-33.33	
	/glass fee: http://developercpage.com/earth-	
Image: The second sec	ingen/lation(lating/latin_MERILINE_OPCC_TC_ decorption	
	fmode ther http://fodc.cen.um	
In personal and balancescian and balancescian services (Section 2014), and an analysis of the section and an analysis of the section and an	enion and the store of the stor	
Programmers (a) A supporting (b) support (tee: http://benado.arg/wcord/rd80036	Natication: https://www.nature.com/articles/at1895 135-00609-y
	245 New Yalps//Senado arg/Incords/8002241	
Automatical processing of the second seco		
B Contraction Description Descripion <thdescription< th=""> <thdescri< td=""><td>dziog - enti-viewe: https://www.wrt.org/sppincetore/wspc/f stac/fillent-y</td><td>h-holiwed</td></thdescri<></thdescription<>	dziog - enti-viewe: https://www.wrt.org/sppincetore/wspc/f stac/fillent-y	h-holiwed
Notice and a second of the sec	alog arb www.htp://www.wr.org/application/wappli	Included, chauda be used with caution due to its scarse resolution (1 km), the age of the input data prior to 20216, and related caveals.
Diportunities	dia et vere har her a	histored, should be used with caution due to be
	direg web-www.http://www.wn.ograppication/wapc/t dire/Minit-y	Included, chaudd an used with charlon due to its scarse resolution (1 km), the age of the input data prior to 20219, and related cavasts.
An Alexandra Contraction ContractionContraction Contraction Contraction Contraction Contraction Contra	and viewer https://www.wr.org/application/wapc/f attac/Maintay	5: Nchived, chaudi be used with cautor due to its usarie resolution (1 km), the age of the input data prior to 20219, and related caveats.
Sportantini in the stand bard are strength from the stand bard are strength from the stand are strength from the stand are strength from the strength from t	dulog anti-viewer. https://www.wrt.org/application/Mapo/S attac/Maint-y	Noticed, should be used with caution due to its
nakana (kapi 2019 2012 ang kapi kapi kapi kapi kapi kapi kapi kapi		staarse resolution (1 km), the age of the input data prior to 2029, and related cavets.
1 Hongen Baland 2019 (EDD), Laboral Tare on registrary faces Case with Advances of the control o	Exta upor request, Sode availate: ew/po https://code.sathengine.google.com/eet.chilBibtado decrasBobelior2c	Addition fb https://www.science.org/do/33.1136/science.aout868
22 Indigrade Totale La Politacia Fonde Politacia	Data upon request, Cude translator. Https://cude.stathengine.google.zam/eet-chttBibtadt Mcc7a2005482722	NSSCEDON NSpC//www.scence.org/ds/25.1538/scence.aout868
a performa lar de la construcción de la construcció	en.st. Nee. https://benado.arg/incords/185888 sociela	
	rgidazi mek	Addiction http://www.nature.com/addiche/addiaba 30 200-2000-x
Nonetal Intercomposition Aurorg Tele Statistics Provided Auror	(gldar, 1989) 1785 Startiger, // Arta. Shidoofla verheatoli, erg/documenti, /25.547 NRZ 7444 6895 513 788 Shidolahout	N 100268-4
Normal Participant Open Partitipant Open Partitant<	grity 2 apan request. https://www.farestandscapenitegrity.com/download- htm://	Addication https://www.nature.com/articles/at1007- 020-19080-9
Manaca nanada dana ang ang ang ang ang ang ang ang ang		
B Mp/41 Nov2 Mpk 2004 Model typical Provided Sign A model hybrid funds Model hybrid funds and model hybrid services and model hybrid hybri	eat found yet	Nationalan Mationalan Majo://www.comoredirect.com/somore/witcle/stay/ar
Not for the yar 200 Not for the yar 200 Not dependent website website website Not for the yar 200 Not fo	eeb-vewer.http://intenitiv.walductandumandor.de	(10034433713000644
		100///www.fortheran.cog/purnak/y/ant- thpc//www.fortheran.cog/purnak/y/ant- conce/whicles/b0.8889/fpr.2021.689320/ful





Annex 3: Guideline and template of country reports

Guideline how to fill in the country report

The country portfolio should serve as first input information for the following tasks in WG1 "Data and knowledge" in DSS4ES:

- T1.1: EU-wide review of existing digital technologies for landscape inventorying and monitoring.
- T1.2: Review of "Internet of things" and Big Data for landscape management.
- T1.3: Evaluate global forest databases and national forest inventory data, assess data quality, identify missing data components and verify and validate knowledge base to harmonize the data for common uses.

A report submission to COST is due by <u>March 2025</u> that will cover aspects of these tasks. The collected country reports (the country portfolio) will be complied / merged by the WG 1 leader and submitted as one report to COST. Please submit your individual country report latest <u>until 10th September 2024</u> to: janina.kleemann@geo.uni-halle.de

In DSS4ES, we are planning to look at the transitional areas between forest and other land uses, e.g. agriculture or urban areas. In these transitional areas, different functions and services of ecosystems can overlap or even new functions and services can emerge (e.g., edge effects) due to its mixed land use and land cover character. Furthermore, new synergies and trade-offs between these different land use types could occur. Please check for more information the MoU (project description) of DSS4ES.

In this country portfolio, we aim at looking at – primarily spatial – data of landscape information <u>on national level</u> that can be directly or indirectly related to forest. It does not need to be only remote sensing data but it can be any kind of spatial data on national level. We focus on the national level in order to keep the workload for the reporting low (at first stage). We understand that you might be aware of many different projects at different scales but these data might be added later in the process of DSS4ES.

In order to avoid double work, **members of the same country could cooperate to fill in the country report together.** You can find your country partners in e-COST. However, you might have different expertise within your country, e.g. one expert is specialist in forest and the other in agriculture – you may fill in the table according to your expertise differently where you can also fill in the table separately.

----- How to fill in the country report-----

Your country: Please enter here the name of the country for which you will fill in the report (for which you are representative in DSS4ES).

Author(s) of this report + institutional affiliation(s): Please enter here the names of COST members (or beyond) who contributed to the report in order to acknowledge their contribution. The order of authors can reflect the level of contribution (strongest contribution as first author). Please also enter your/their institutional affiliations (usually, it is the place where you are employed).

Date of final changes made in this document: Please enter here the date where final changes were made in this report in order to document the topicality; this can be also the submission date to the WG 1 leader.

Short conclusions on the documentation of the spatial data / data bases from your country for DSS4ES (please write a text here and refer to Table 1): Here, you can enter text of Table 1 as summary – which perception of data availability do you have or which experiences did you made while filling in Table 1? What was striking for you while filling in Table 1? It will also potentially help us to better understand how you have filled Table 1. This text can be combined with the following section "Data gaps / data problems". Please write the text in a way that we can see to which column / category in Table 1 you are referring to.

Data gaps / data problems especially for which categories, spatial levels, time spans, ecosystem services, etc. from your country (please write a text here and refer to Table 1): Here you can write specifically to which scale, for which time period, for which landscape/land use type or ecosystem services, etc., data have been less or more available in comparison to other categories. Which spatial data were better accessible or available than other spatial data? Please write the text in a way that we can see to which column / category in Table 1 you are referring to.

Recommendations to improve the data base in the frame of DSS4ES (general or country-specific but please specify in your text): Here, you can write a text with future direction / outlook. What needs to be done to improve data availability, accessibility, data quality, etc. of your country on national level in the frame of DSS4ES? If you like, you can also refer to data availability, accessibility, quality, research needs in general in the frame of DSS4ES but please mention it specifically in the text (to which scale, level, country you are referring to).





Table 1: Overview of available forest-related spatial data of your country on national level for DSS4ES. Please mark the columns / row 1) with "—" where no data were available and 2) with "?" where no data were identified (data might be there but you could not find it.) You can also use the Excel table and send it as attachment if space is not sufficient here. In addition, you can add forest-related data on global level or general data that could be useful in the frame of DSS4ES.

Data name	Institution	Product	Description	Product type or data type	coverage	resolution	Frequency of data acquisition		Sensor or data base		use / forest	which	accuracy of data (%)	data	Link / Reference to the data	Comment
Common name of data (or short version) according to the website, e.g. Copernicus Land Monitoring Service	It is the institution which creates /provides the data, e.g. Copernicus	Global Forest		E.g., raster- classified, continuous, vector data	on national level (if	100 m,	annually, periodically	which years data are available, e.g.,	E.g., sensor: TanDEM-X, Sentinel -2; data base: Land Cover Characteristics database (GLCC) from AVHRR	classes: canopy cover > 90%, canopy cover 10- 90%; forest cover, tree density; closed forest, open	enter here the underlying land use / forest definition of the data / product, e.g. FAO forest	the ES for which the specific data can be potentially used (for an ES analysis) or is already used,	view of the map maker (the producer),	(by registration only, by payment	Link to the Website /download	Any comment you want to make related to data in the specific row





Annex 4: Generic terms and terminologies that were used in the country reports

Product type or data type	Other Terminologies that were used in the country reports					
	Raster Data, Raster, WMS Mapserver, spatial data, spatial map, Mapserver, raster classified					
Spatial Raster	raster continuous, mapping, raster binary, GRID, GeoTIFF, Orthophotos, Map, Interactive					
	maps, map applications, Cartography					
Spatial Vector	Vector data, vector, GIS database (shp), GIS database (gdb), ESRI Shapefile, WMS, WFS,					
	Shape, ESRI FileGeodatabase, GML, Shape file, Geodatabase (gdb), GIS Layers, map					
Statistical Database	Database, numerical data, qualitative data, statistical estimates, non-spatial, csv/xlsx, Excel, xml, statistic, Forest Management Plant, tables/graphs, attribute data, field survey					
Text	Brochure, Report, documentation					
Spatial Point Cloud	LAS point cloud, LIDAR point cloud					
Spatial coverage	Other Terminologies					
National level	Countries Name, National level map, Forested areas (national), Coillte management areas, Whole Country, Country Scale, National, Nationwide					
Regional level	Entity level					
Provincial level	Cantonal level, Galicia (Spain), parts of					
Others	Plot level, stand level, NUTS1, NUTS3, scattered samples, N / A					
Frequency	Other Terminologies					
Daily						
Every x days						
Monthly						
X times a year						
Annually	Annual updates, yearly, every year, annual					
Every x years	~ x years, x years					
Decadal						
Decaual	every 10 years, ~10 years					
Regularly updated	Continuously updated, periodically updated, permanently updated, permanently, systematically updated,					
Not periodically	Non-regular, x years available, updated irregularly, not determined, updated as needed,					
	dynamically updated, long term					
Once	One year only, not planned, not updated, one time, not applicable					
NA	n/a, N/A					
Spatial resolution of scale	Other Terminologies					
other	High, x%,					
334:20:00	1:200.000 -> 1:20000, 20000 for Spatial Vector					
10	10m, 10x10m for spatial Raster					
1000	0.1ha, 1km for spatial Raster					
25cm	0.25 for spatial Raster					
4	4pnt/m2 for Spatial Point Cloud					
	Other Terminologies					
Access to Data						
Access to Data open access	Free, online, link, open, registration needed, public access, open source					
	Free, online, link, open, registration needed, public access, open source Limited, once per year, upon request, partially open, partially accessible, viewing is open, available upon agreement, public access restrictions					





Annex 5: Country Reports (countries alphabetically sorted)

This annex contains the text files provided by the authors of the countries about a) Short conclusion on the documentation of the spatial data / data bases of the specific country, b) Data gaps / data problems especially for which categories, spatial levels, time spans, ecosystem services, etc. of the country, and c) Recommendations to improve the data base in the frame of DSS4ES. The table of the respective country (Table 1 in the template of Annex 3) with the information about the data (sets) is stored as Excel file in a data repository here: http://dx.doi.org/10.25673/1914118-9

- 1. Albania
- 2. Austria (no text file provided but data stored as Excel file)
- 3. Bosnia and Herzegovina
- 4. Czech Republic
- 5. Germany
- 6. Ireland
- 7. Italy
- 8. Latvia
- 9. Lithuania
- 10. Poland
- 11. Portugal
- 12. Romania
- 13. Serbia
- 14. Slovakia
- 15. Slovenia
- 16. Spain
- 17. Sweden
- 18. Turkey / Türkiye



1. Country Report: Albania

Author(s) of this report + institutional affiliation(s):

- Prof. Assoc. Dr. Jostina Dhimitri, Department of Geography, Faculty of History and Philology, University of Tirana, Albania
- Assoc. Prof. Albina Sinani, Department of History, Anthropology and Geography, Faculty of Education and Social Sciences, "Eqrem Çabej" University of Gjirokaster/Albania 6001

Date of final changes made in this document: 10 Oct. 2024

Please note that Table 1 is stored here: http://dx.doi.org/10.25673/1914118-9

Short conclusions on the documentation of the spatial data / data bases from your country for DSS4ES (please write a text here and refer to Table 1):

Forests are not only vital components of our natural ecosystems, but they also play a crucial role in the continuity of life and wellbeing of Albanian society. The National Forestry Agency, in Albania, has as its mission the good governance of forests at the national level, their preservation and development, the sustainable and multifunctional use of resources in the national forest fund, as a natural asset of national importance.

The documentation of spatial data related to Albania's forest and pasture resources provides insights for sustainable land management and decision support systems (DSS4ES). In 2021, Albania's forest and pasture fund encompassed a total area of 1,716,824 hectares, representing 59.7% of the country's total land area. Within this fund, forests accounted for 1,146,724 hectares, which is 66.8% of the total forest and pasture area. Pastures comprised 448,750 hectares, equating to 26.1% of the forest and pasture fund. Notably, areas classified as forest vegetation and unproductive lands made up 121,350 hectares, or 7.0% of this fund. The inclusion of forests within protected areas has led to an increase of 94,882 hectares compared to 2020, highlighting the importance of conservation efforts. According to the National Forest Inventory (IKPK), forests in Albania cover 65% of the national territory, which translates to approximately 0.65 hectares, covering around 35% of the total area (Forest Europe, 2020). The national forest fund, as reported by IKPK in 2021, has a total area of 1,197,000 hectares, with a standing volume of 57.7 cubic meters. This data emphasizes the important role of forests in Albania's ecological and socio-economic landscape, providing valuable resources for energy, tourism, and biodiversity conservation, while also informing policies and management strategies for sustainable development.

The information in Table 1 summarizes more than 10 data sources on forests in Albania, which are qualitative and quantitative, absolute and relative ones, and can potentially be included in COST analyses.

Data gaps / data problems especially for which categories, spatial levels, time spans, ecosystem services, etc. from your country (please write a text here and refer to Table 1):

Based on the information provided in the table 1 regarding various data sources on forests in Albania, several data gaps and problems can be identified. Addressing these gaps is essential for improving the quality of analyses and decision-making processes in forest management and ecosystem services assessment.

- a) Although some data sources touch on ecosystem services like biomass and CO2 sequestration, evident in the technology used for heating, where according to the 2011 Census, about 63% of households in rural and urban areas used stoves for heating with firewood.
- b) There is a lack of comprehensive assessments that quantify these services across different forest types.
- *c)* While documents like the Forest Policy Document for 2030 provide insights into forest management strategies, there is a need to find more detailed information on the implementation and effectiveness of these policies at local level.
- d) Most data in this table (1) are presented at a national level, which may obscure important local variations in forest health and usage. Local assessments are essential for tailoring management strategies to specific regions and communities.
- e) While some datasets are available online, there may be barriers to access, such as language or technical requirements. Making data more user-friendly and widely accessible would promote better engagement from stakeholders and researchers.



Recommendations to improve the data base in the frame of DSS4ES (general or country-specific but please specify in your text):

Improving the database concerning forests in Albania is crucial for enhancing decision-making processes in forest management and ecosystem services assessment. Based on the identified gaps and problems, some of the recommendations might be proposed:

- a) Conduct detailed assessments that quantify various ecosystem services provided by forests, including carbon sequestration, biodiversity support, and recreational value. This could involve establishing a standardized framework for measuring these services across different forest types, enabling more robust comparisons and evaluations. Utilize remote sensing and GIS technologies to gather more precise data on forest health, biomass, and changes over time. This technology can enhance the spatial resolution of ecosystem services assessments and provide timely information.
- b) Develop a systematic approach to monitor and evaluate the effectiveness of forest management policies. This could include establishing performance indicators and regular reporting mechanisms that provide feedback on policy outcomes at local levels. *Stakeholder Engagement*. Foster collaboration among stakeholders, including government agencies, local communities, and NGOs, to ensure that the policies are effectively implemented and adapted to meet the needs of diverse forest users. Engaging local communities can enhance compliance and improve the relevance of policies.
- c) Implement initiatives to gather data at local and regional levels, allowing for a more nuanced understanding of forest conditions and management practices. Local inventories and community-based monitoring programs can help capture variations that national data may overlook. *Capacity Building*. Provide training and resources to local stakeholders and organizations on data collection methodologies and the importance of local assessments. This will empower communities to contribute to data gathering and improve local forest management practices.

Other Notes:

1. Request 1. The forest area in Albania is about 1 million ha, occupying about 36% of the country's area, with an average of 0.36 ha/inhabitant. This figure is relatively average compared to other countries in the region, where Montenegro has the highest with 0.9 ha/inhabitant, Croatia with 0.44 ha/inhabitant and Serbia with 0.3 ha/inhabitant. The estimated timber volume is around 55 million m3, with a decrease of 20 million m3 from 2005, thus reducing the quality of our forests and characterizing us as a "forest rich country". In recent years, forests have taken an ever-increasing place in the political agenda and governance priorities, realizing the importance of forests for the quality of life, economic and social development of the country and natural balances. In 2022, the total volume of forests is estimated at around 54,063,000 m3, of which 94.0% of this volume consists of public forests and 6.0% of private forests.

The area of the forest fund is generally the same, while the volume has been in an alarming decline, where only for the period 2006-2017 it has fallen by 32%, currently resulting in less than 55 million m3. This shows that we have an available forest fund area, but no forests.

In 2022, the largest area of the forest fund will be occupied by conifers with 49.8%, followed by other species with 35.9% and conifers with 14.3%.

Currently, the area of the forest fund in 2017, according to INSTAT, consists of a total area of 1,051,871 Ha (where 97% are public forests or 1,023,091 ha, and only 3% private or 28,780ha).

The typologies of the forest fund consist of 36% trunks, 28% stumps and 36% bushes. From the data of INSTAT, it results that 14% of the area of the forest fund is occupied by coniferous forests (where 9% is black pine, 1% spruce and 4% other conifers). The largest part of the surface of the forest fund, namely 50%, is occupied by pines (16% oak, 29% oak, 0.17% poplar and the rest by other pines). While 36% is covered by bushes (where the gorse has 12.6% of the surface, 9% is taken and other bushes 14.23%).

While the age of the forests consists of 22% trunks over 100 years old, 6% stumps over 40 years old and 30% bushes over 20 years old. It is noted that because of overexploitation, Albania is currently characterized by the fact that it has young forests. The volume of forests has a value of about 55 million m3 per foot and according to the typologies, it turns out that 84% of the volume consists of trunks, 10% of the volume consists of stumps and 6% of the volume consists of bushes.

The extent of the forest fund according to the four major development regions in Albania (*as evidenced by their extent according to the colors on the map of Albania*), results in 31% of the territory in the Northern Region, 19% of the territory in the Central Region, 31% of the territory in the Region South-East and 19% of the territory in the South-West Region. Referring to the 12 districts of the country, the distribution of the area of the forest fund is presented according to the following chart, where Shkodra District leads with 20% (*over 210 thousand ha*), followed by Elbasan and Korça with 13% each, Dibra 12%, Lezha 11%, followed by Kukës District with 10% of the forest fund (with over 100 thousand ha). According to the ranking of the counties, it turns out that only 6 counties occupy about 80% of the total area of the forest fund in Albania, while the remaining 20% of the forest fund is occupied by the other 6 counties together (Gjirokastër with 6%, followed by Vlora, Berati, Tirana, Durres and to finish with Fier County with only 1%).

Protected natural and tourist areas in our country are considered protected land and water due to the biological diversity of the natural and cultural assets they offer. Protected areas in 2022 occupy a total area of 608,684 hectares, representing 35.1% of the area of the forest and pasture fund as well as about 21.2% of the total area of the country. During the year 2022, after the process of revising the borders and evaluating the environmentally protected areas, the network of protected areas is defined with 4 (four) categories from the 6 (six) that were in 2021, whereas because of this evaluation are reflected changes in both their number and surface area. In 2022, the largest area of protected areas was occupied by national parks with 49.5% of the total area, followed by managed nature reserves with 36.8%, protected landscapes with 13.45% and natural monuments 0.25 %.

2. Request 2. According to a study conducted by the Albanian Center for Economic Research, firewood covers 68% of energy needs in rural areas during winter and 53% during summer (*when used as a source of cooking*).

The forest sector has never entered the list of strategic priorities, in parallel with other natural resources such as water or land. A phenomenon encountered in the rural population is precisely the high consumption of wood for heating and cooking, where according to the 2011 Census, about 85% of families in rural



areas use firewood for heating. Forest management is currently done by 61 municipalities, except for about 15% of the forest funds that are Protected Areas and managed by AKZM (National Agency of Protected Areas).

In the last twenty years, the national forest fund has decreased by 30 million m3 (*about 1.5 million m3/year*), or by 40% of it, and the area with virgin forests has decreased by 85%, or from 70 thousand ha that was in 1997, today we only have about 11 thousand ha. The cutting of forests for firewood is about 2-2.5 times more than their annual growth.

3. Request. 3: Forests are an important resource for promoting tourism, creating recreational facilities and performing many sports activities, so the consequences would be directly evident in tourism, with image/beauty damage. Positioning forests as a government priority, as one of the important and vital resources and increasing awareness and sensitization on forests. After 1945, afforestation campaigns were extended to mountainous and lowland areas, mainly along the banks of rivers and in the hills around cities. Over 80% of the afforestation was done with conifers (wild pine and soft pine). The cultivation of forests with Mediterranean pine continued until 1991. Forest improvements consisted of clearings, cuttings, re-cuttings, releases, care and thinning of timber mainly in forests of oak. To preserve forest reserves, the amount of timber cut or damaged should not exceed the average growth rate of the forest.

But the use of wood for heating and cooking in rural areas has led to the cutting for decades of an amount of wood material twice the productive potential. This has led to the reduction of the inherited forest fund over the years, damage to the forest structure and the quality of timber. However, the use of wood for heating, mainly in rural areas, decreased after 1990, because of the rural exodus of the population. This has influenced the improvement of the natural growth of forests. Meanwhile, the demand for construction materials has decreased compared to 1989, because there is no more demand for poles from the mining industry, for buoy branches, etc.

Secondary forest products include spontaneous medicinal and aromatic plants, plant essences, tannins and resins, resins, etc. for the collection, processing and trading of medicinal plants, with activity in the country and abroad. The leverage of medicinal plant collection is twofold: as a source of income for the rural population and as products with export value.

During the period 1990-1994, there were no investments for mountain systems. They were restarted after 1994, by donors, the Ministry of Environment, Forestry and Water Management, the World Bank, etc., and focused on the maintenance of mountain stone shelters. The forest fund was severely damaged during the transition period, especially from the abusive cutting of pine, fir, oak, and log forests. This process continues in forests that do not have municipal status. The almost complete lack of investment in forests during the transition was accompanied by negative consequences for secondary forest products, biodiversity (*massive burning, uncontrolled hunting, etc.*), forest quality (*lack of clearing, improvements, new afforestation*), bringing about the degradation of forest surfaces, the activation of erosive processes, etc. As a result, the forest area per inhabitant has decreased.

Forests are a source of income and a source of seasonal employment for the entire rural community. For the sustainable development of the forest economy, it is important:

-increase, renewal and protection of forest wealth.

-the strengthening of technical and legal measures for the conservation and good administration of forests, through - the licensing of serious private entities.



2. Country Report: Austria

Only Table 1 available. Table 1 is stored here: http://dx.doi.org/10.25673/1914118-9



3. Country Report: Bosnia and Herzegovina

Author(s) of this report + institutional affiliation(s): Vladimir Stupar, University of Banja Luka, Faculty of Forestry

Date of final changes made in this document: 9th Sept. 2024

Please note that Table 1 is stored here: http://dx.doi.org/10.25673/1914118-9

Short conclusions on the documentation of the spatial data / data bases from your country for DSS4ES (please write a text here and refer to Table 1):

Four datasets were collected all in vector format, three in polygon and one in point vector format. Two datasets are available at the entity level, and the other two at the state level. One dataset is from 1960s, the other is from 2006-2009, while other data are updated every 10 years. The majority of datasets have high declared accuracy (around 97%), however this is to be taken with caution. No data is publicly available (in hold of public enterprises), while one set is not even published so its data were never practically used.

Data gaps / data problems especially for which categories, spatial levels, time spans, ecosystem services, etc. from your country (please write a text here and refer to Table 1):

The biggest problem is that the data made every ten years is not publicly available, and is based on NFI from 1960s. Quality of all data is questionable, owning it to the methodology used or technical issues of data acquisition. This is especially true for spatial data about non-forested areas that are eligible for reforestation. Also, there is a lack of biodiversity data, weather it is habitat diversity or species diversity.

Recommendations to improve the data base in the frame of DSS4ES (general or country-specific but please specify in your text):

The database could be improved by adding new data categories into the data acquisition methodology (habitat types at the level of EUNIS habitats/European vegetation framework or similar international classification system). Also the database would benefit from the use of remote sensing techniques which are not used or not used enough in BiH forestry. Also, there is no centralized mechanism for data storage and exchange at the national level.



4. Country Report: Czech Republic

Author(s) of this report + institutional affiliation(s):

Michal Synek and Jan Máslo, The Forest Management Institute Brandýs nad Labem, Czech Republic

Date of final changes made in this document: 9th Sept. 2024

Please note that Table 1 is stored here: http://dx.doi.org/10.25673/1914118-9

Short conclusions on the documentation of the spatial data / data bases from your country for DSS4ES (please write a text here and refer to Table 1):

Forests are well covered by different data sources in the Czech Republic (NFI, remote sensing, forest management plans etc.). The most accurate, up-to-date, and comprehensive source of information on Czech forests is the national forest inventory. Over its more than 20-year history, the Czech NFI has taken a series of methodological steps to meet the requirements of international reporting, such as adopting the specific forest definition (FAO FRA) and setting a strict time schedule of aerial photointerpretation and field survey (since 2011) that ensures not only spatial, but also temporal representativeness of NFI data and results. Since 2016, the Czech NFI has become a continuous survey, so a representative sample of plots is surveyed in every year with five-year plot revisit period, without any interruption. However, the NFI data is not sufficient for a range of information, especially for long time series (back in history) and interactive spatial data. For comprehensive information on forests, it is therefore necessary to use other data sources (Registers and statistics, remote sensing etc.). Nevertheless, it is also essential to have information on landscape where there is no tree cover. Regarding agriculture land, the most reliable source of information is the LPIS (Land parcel identification system). Land cover categories are best covered by the Consolidated layer of ecosystems.

Data gaps / data problems especially for which categories, spatial levels, time spans, ecosystem services, etc. from your country (please write a text here and refer to Table 1):

Some data sets do not have a time series and are only available for a limited period. It is not certain whether or when they will be updated. In general, there is lack of spatial data. Most of the data sources focus only on a particular sector and a specific land use. The complexity of quantifying ecosystem functions and services requires a larger data set, considering overlaps between the various sectors. A related issue is the security policy for data exchange and use. Potential data gaps can be assessed based on a methodology, which will be used for valuation of ecosystem services. Synergies between the different data sources and their inter-operability is the main challenge in the upcoming period.

Recommendations to improve the data base in the frame of DSS4ES (general or country-specific but please specify in your text):

No comments now.



5. Country Report: Germany

Author(s) of this report + institutional affiliation(s):

- Daniel Gruschwitz, Svenja Dobelmann, and Michael Thiel, Earth Observation Research Cluster, Institute of Geography and Geology, Julius-Maximilians-University of Würzburg, John-Skilton-Str. 4a, 97074 Würzburg, Germany
- Janina Kleemann and Madina Gast, Martin-Luther University Halle-Wittenberg, Institute of Geosciences and Geography, Department of Sustainable Landscape Development, Halle (Saale), Germany

Date of final changes made in this document: 4 Sept. 2024

Please note that Table 1 is stored here: http://dx.doi.org/10.25673/1914118-9

Short conclusions on the documentation of the spatial data / data bases from your country for DSS4ES (please write a text here and refer to Table 1):

In total, 17 datasets were collected on national level for Germany. The majority of datasets (11 items, 65%) were raster data, 5 vector data, and 1 in csv-format (no. 1 in the table). Three datasets were only for the Federal State Baden-Württemberg. At least 6 datasets (35%) are based on the national forest inventory. Nine datasets (53%) area based on Sentinel-1, among others. The spatial resolution ranged from 5m to 2.5 km. The oldest dataset was from 1987 of the national forest inventory but which has been repeated/updated in 2002, 2012, and 2024 (no. 1 in the table). Seven datasets (41%) have an annual update. Five datasets were only once updated – the Dominant Tree Species, stocked wooded land (conducted by the Thünen Institute), forest ownership types, and tree high structure (no. 5, 6,7,13, and 14 in the table). The producer accuracy was for 3 datasets > 90% but we could not identify the producer accuracy for most of the datasets. The majority of datasets seems to be open access (13 datasets, 77%). There are numerous land cover data that are suitable for a variety of ecosystem services. A focus in the data seems to be on carbon (NPP, biomass, etc.), which is particularly suitable for the provisioning ecosystem services energy, material/biomass, and carbon storage.

Data gaps / data problems especially for which categories, spatial levels, time spans, ecosystem services, etc. from your country (please write a text here and refer to Table 1):

There is less information on data/producer accuracy (no information about the data quality) of the Germany-wide data sets compared to the Europe-wide datsets. However, this is often due to data from forestry inventories and field measurements. The spatial resolution is not yet resolved enough to make precise statements about biodiversity or pollination. The cultural ecosystem services are hardly covered, which might be due to the fact that cultural values are difficult to quantify and often contain many different (also non-spatial) aspects. Overall, more ecosystem services-relevant data could be collected, for example, for water, soil or cultural ecosystem services, in addition to the forest-specific data sets.

Recommendations to improve the data base in the frame of DSS4ES (general or country-specific but please specify in your text):

In general, it would improve the usage of data when data collection methods, data types and could be used in a comparable format but this has been a common problem in forest-related data. If possible, data accuracy should be added as information to metadata. Data could be enriched by collecting more data that is also related to cultural ecosystem services, e.g. tourism, landscape aesthetics and landscape appreciation. However, also here, we know that this type of data collection is subjective and can vary over time and with different stakeholder groups, age, and generation.



6. Country Report: Ireland

Author(s) of this report + institutional affiliation(s): Francesco Martini (Botany Department, School of Natural Sciences, Trinity College Dublin, Ireland); Markus Eichhorn (School of Biological, Earth and Environmental Sciences, University College Cork, Ireland)

Date of final changes made in this document: 9th Sept. 2024

Please note that Table 1 is stored here: http://dx.doi.org/10.25673/1914118-9

Short conclusions on the documentation of the spatial data / data bases from your country for DSS4ES (please write a text here and refer to Table 1): Ireland has a limited forest cover (~11%) compared to most European countries. As a consequence, the datasets available on forests are somewhat limited. We have included some dataset, such as the Irish Soil Information System National Soils Map, which although not directly related to forest can be useful in some contexts. The National Forest Inventory data are available upon request but do not provide the precise location of the plots. In total, there are 11 datasets. Only the National Forest Inventory data are available and collected at regular intervals, although they do not come with a spatial component. We have included them nonetheless as they are the most relevant source for forest data in Ireland. Six datasets are vector and four are raster.

Data gaps / data problems especially for which categories, spatial levels, time spans, ecosystem services, etc. from your country (please write a text here and refer to Table 1):

Some datasets do not have a temporal component and are available only for one year. It is unsure whether they will be updated (for example the National Land Cover Map), and in some cases the data were results of one-time projects and does not seem they will be updated. There is a lack of detailed spatial data. Forest Inventories collected by semi-public companies such as Coillte or private actors are not fully available to the public, data are often incomplete, and the temporal components is unspecified at times. There are case studies of ecosystem services modeling or other studies that have been conducted but they are often limited to specific sites as part of research projects.

Recommendations to improve the data base in the frame of DSS4ES (general or country-specific but please specify in your text):

Many datasets miss a clear temporal component as they are not produced as part of regular monitoring programmes. Besides the NFI data it seems most datasets are not produced regularly.

Metadata is not always available or easy to access and important information (e.g., accuracy) does not seem to be always present.



7. Country Report: Italy

Author(s) of this report + institutional affiliation(s): Simone Corrado, University of Basilicata

Date of final changes made in this document: 11th Sept. 2024

Please note that Table 1 is stored here: http://dx.doi.org/10.25673/1914118-9

Short conclusions on the documentation of the spatial data / data bases from your country for DSS4ES (please write a text here and refer to Table 1):

In Italy, the spatial data sets relevant for Decision Support Systems for Ecosystem Services (DSS4ES) are primarily obtained from the National Geoportal, which provides comprehensive coverage across the entire country and is generally reliable, though it is not specifically focused on forest data. In contrast, the National Inventory of Forests and Forest Carbon Pools (INFC) offers more specialized data on forests, but its mapping is incomplete, and accessing the data can be challenging. Users must contact the data owners, the Carabinieri Command of Forestry, Environmental, and Agri-food Units (CUFA), and the Council for Agricultural Research and Economics (CREA) to obtain these data.

Data gaps / data problems especially for which categories, spatial levels, time spans, ecosystem services, etc. from your country (please write a text here and refer to Table 1):

One major problem is the inconsistency and irregularity of data updates, which are typically project-dependent and not conducted on a regular basis. This makes it challenging to carry out detailed spatio-temporal analyses, especially for long-term studies or those requiring continuous data over time.

These gaps are particularly evident in the specialized data from the National Inventory of Forests and Forest Carbon Pools (INFC), where the mapping is incomplete and often requires direct contact with data.

Additionally, while the National Geoportal provides a broad range of spatial data covering the entire country, these data sets are not always specific to forests and may lack the resolution or thematic detail required for certain ecosystem service assessments, particularly those involving local-level decision-making or habitat-specific studies.

Recommendations to improve the data base in the frame of DSS4ES (general or country-specific but please specify in your text):

As said before, in the Italian context is the irregularity and inconsistency of data updates, which are often dependent on specific projects rather than a systematic approach. This lack of periodic mapping makes it difficult to perform reliable assessments of ecosystem services (ES) over time. To address this, it would be beneficial to establish regular data collection schedules and encourage the integration of remote sensing data to improve data coverage and frequency. The DSS4ES project could play a role in promoting these improvements.



8. Country Report: Latvia

Author(s) of this report + institutional affiliation(s): Ivo Vinogradovs, University of Latvia

Date of final changes made in this document: 3rd Sept. 2024

Please note that Table 1 is stored here: http://dx.doi.org/10.25673/1914118-9

Short conclusions on the documentation of the spatial data / data bases from your country for DSS4ES (please write a text here and refer to Table 1): Consistent data coverage for forest lands to calculate basic ecosystem services is very scarce at the landscape level. There is no national data with comprehensive coverage applicable for the assessment and mapping of ecosystem services across all land uses. Overall, I am very familiar with the data, as I use it in my daily work, so the low quality and coverage are not surprising.

Data gaps / data problems especially for which categories, spatial levels, time spans, ecosystem services, etc. from your country (please write a text here and refer to Table 1): Most of the data is sectoral, focusing on specific land uses. These sectors can spatially overlap, and their precision varies from place to place. Temporal gaps arise from inconsistent data collection and a reliance on manual input. Data on protected habitats could be the most promising to use, but many forest habitats have been cut down due to inadequate legislation.

Recommendations to improve the data base in the frame of DSS4ES (general or country-specific but please specify in your text): I believe that future data sources should be based on remote sensing data combined with national statistics, with the hope that one day this data will be consistent at the European level. Additionally, for DSS4ES, this combination would provide the most suitable results.



9. Country Report: Lithuania

Author(s) of this report + institutional affiliation(s): Gintautas Mozgeris, Vytautas Magnus University

Date of final changes made in this document: 11th Sept. 2024

Please note that Table 1 is stored here: http://dx.doi.org/10.25673/1914118-9

Short conclusions on the documentation of the spatial data / data bases from your country for DSS4ES (please write a text here and refer to Table 1):

Most of the data listed in Table 1 are available from the Lithuanian geospatial infrastructure portal at <u>www.geoportal.lt</u>. Most of the descriptions were based on metadata of each data set. As a rule, most of data sets are open and can be ordered and downloaded from the geoportal. However, most of the data sets are also directly available from the institutions which have developed them upon request. All data sets listed in the table below have been used for mapping ecosystem services by forests and forested landscapes. As a rule, the information from the data sets, used independently or together with other data, can serve as proxies for diversity of ecosystem services. State forest cadaster data holds records on all forest compartments of the country and it has been widely used for scenario modelling, decision support and ecosystem service planning.

There are some specific historical data sets on forest lands mentioned in the table below, which are available directly from the developers and potentially valuable for ecosystem service modelling.

Data gaps / data problems especially for which categories, spatial levels, time spans, ecosystem services, etc. from your country (please write a text here and refer to Table 1):

Most of the data sets available from Lithuanian geospatial infrastructure portal are continuously update and can be considered as the optimal sources of information. However, the State forest cadaster is under reforms in Lithuania nowadays. Therefore, the quality of State forest cadaster is declining. Lowest level of relevance is in the private owned forests.

Recommendations to improve the data base in the frame of DSS4ES (general or country-specific but please specify in your text):

It is hard to believe, that the DSS4ES will solve the problems with Lithuanian data for forestry and special planning. New approaches in building forest resource information system are planned. To implement the conditions of GHG accounting in LULUCF sector, the development and use of geographically explicit data is coming. The plan is to have a 25x25 (10x10) m virtual sample plot system with key forest characteristic indicated. The information system under development will be fully compatible with the needs for forest management scenario modeling.



10. Country Report: Poland

Author(s) of this report + institutional affiliation(s):

- Andrzej Talarczyk, (1) Forest and Natural Resources Research Centre, Warsaw, Poland, (2) Taxus IT, Warsaw, Poland
- Nugraha Nurrochmat, Warsaw University of Life Sciences, Warsaw, Poland
- Wojciech Kędziora, Warsaw University of Life Sciences, Warsaw, Poland

Date of final changes made in this document: 8th Oct. 2024

Please note that Table 1 is stored here: http://dx.doi.org/10.25673/1914118-9

Short conclusions on the documentation of the spatial data / data bases from your country for DSS4ES (please write a text here and refer to Table 1):

Around 80% of Poland's forests are public, most belonging to the State Treasury. Apart from national parks and maritime authorities' forests, all State Treasury forests are managed by a single organization – State Forests Holding. For this reason, Poland has a well-developed system of collecting, processing and sharing information on forests. Forest information systems are computerized and rather sophisticated. Since 2011, a single forest data collection system named Forest Data Bank has been in operation.

Poland has a relatively well-established framework for forest-related spatial data that may support DSS4ES. The key institution is the Forest Data Bank, but it is supplemented by organizational units of the State Forests Holding, General Directorate of Environment Protection, Forest Research Institute, land cadaster departments in county offices and the Chief National Surveyor, Institute of Meteorology and Water Management. All these institutions produce and maintain many high-quality datasets and data products related to forests.

Data gaps / data problems especially for which categories, spatial levels, time spans, ecosystem services, etc. from your country (please write a text here and refer to Table 1):

Despite the good spatial data infrastructure (table 1), some notable gaps and issues could hinder effective decision-making:

- 1. Temporal Coverage and Updates: many datasets are updated periodically but gaps can be noted, especially concerning data on private forests. They are supervised by county offices that often experience budgetary constraints. The frequency of acquisition may also not be sufficient for certain applications requiring near-real-time data.
- 2. Spatial Resolution: Although many datasets are available at fine spatial resolutions (e.g., 10m to 100m), data with very high resolution is often restricted, limiting its accessibility for detailed, site-specific analysis.
- 3. Ecosystem Service Assessments: Certain ecosystem services, such as e.g. pollination, recreation, are underrepresented in the available datasets.
- 4. Data Accessibility: Most datasets are publicly accessible. Some critical data, such as raw National Forest Inventory and forest monitoring data, are subject to access restrictions.

Recommendations to improve the database in the frame of DSS4ES (general or country-specific but please specify in your text):

None at the moment



11. Country Report: Portugal

Author(s) of this report + institutional affiliation(s): Sofia Corticeiro, University of Aveiro

Date of final changes made in this document: 3rd Sept. 2024

Please note that Table 1 is stored here: http://dx.doi.org/10.25673/1914118-9

Short conclusions on the documentation of the spatial data / data bases from your country for DSS4ES (please write a text here and refer to Table 1):

Portugal has a relatively well-established framework for forest-related spatial data that may support DSS4ES. Key institutions like the Instituto da Conservação da Natureza e das Florestas (ICNF), the Direção-Geral do Território (DGT), and the Instituto Português do Mar e da Atmosfera (IPMA) provide comprehensive datasets covering aspects such as forest cover, fire risk, land use, and protected areas (table 1). The data is generally of good quality, with regular updates (sometimes with a frequency of acquisition to higher) and reasonably high spatial resolution, ensuring its utility for a broad range of applications, from conservation planning to forest management. Several national and European-wide datasets, such as the National Forest Inventory (NFI) and Corine Land Cover (CLC), offer detailed classifications and are accessible for various ecosystem service assessments, including biodiversity conservation, carbon sequestration, and fire risk management. These datasets are typically available in GIS formats, allowing for easy integration into DSS tools.

Data gaps / data problems especially for which categories, spatial levels, time spans, ecosystem services, etc. from your country (please write a text here and refer to Table 1):

Despite the good data infrastructure (table 1), there are some notable gaps and issues that could hinder effective decisionmaking:

- 1) Temporal Coverage and Updates: While datasets like the National Forest Inventory and Corine Land Cover are updated periodically, the frequency may not be sufficient for certain applications requiring near-real-time data.
- 2) Spatial Resolution: Although many datasets are available at fine spatial resolutions (e.g., 10m to 100m), data with very high resolution is often restricted, limiting its accessibility for detailed, site-specific analysis.
- 3) Ecosystem Service Assessments: Certain ecosystem services, such as e.g. soil fertility, pollination, and water purification, are underrepresented in the available datasets.
- 4) Data Accessibility: Although many datasets are publicly accessible, some critical data, such as high-resolution forest biomass and carbon stock data, are subject to access restrictions.

Recommendations to improve the data base in the frame of DSS4ES (general or country-specific but please specify in your text):

To enhance the utility and comprehensiveness of forest-related spatial data in Portugal for DSS, it is recommended to increase the frequency of data updates, particularly for dynamic environmental challenges like climate change and land use changes, and to improve spatial resolution. Expanding the coverage of ecosystem services will allow for more holistic environmental management, and improving accessibility to restricted datasets will facilitate broader use among researchers, public entities and local communities.



12. Country Report: Romania

Author(s) of this report + institutional affiliation(s): Bogdan Popa, Aureliu Halalisan, Nicolae Talpa, Mihai Hapa

Date of final changes made in this document: 10th Sept. 2024

Please note that Table 1 is stored here: http://dx.doi.org/10.25673/1914118-9

Short conclusions on the documentation of the spatial data / databases from your country for DSS4ES (please write a text here and refer to Table 1):

As of the final changes in the document, there are 4 types of forest-related data of Romania on national level with either available data, limited data or no access at all. Among these 4 sets of data

- 1 database, namely NFI database (hard and complex set of data) is not available for the general public however civil society can use the summary provided on the website and upon requests, might receive additional data.
- The 2nd database which consists of Forest management plans which are compulsory in Romania if you manage forests
 over 10 hectares, are available to a certain extent on different sources however, upon requested, the National forest
 administration could provide a set of data for various forest characteristics and in special cases, data sets (management
 unit descriptions) from forest management plans in forests owned by the states. While state forests are seen as public
 goods, hardly any institution or body can gather data from private forest owners.
- The 3rd, GHG Inventory, upon request, is an attainable type of data, both estimations of carbon and stand related data at national level.
- 4th, Forest map based on ecosystem units of Romania is a cartography-map type of data, should also be under the form of a raster or vector and upon request, could be obtained since it is owned by the INCDS.

Other data would come from reports of either State forest administration or certification bodies as well as National Institute of statistics which publishes an annual national report on forest statistics.

Data gaps / data problems especially for which categories, spatial levels, time spans, ecosystem services, etc. from your country (please write a text here and refer to Table 1):

There are not so many datasets available, most of them are owned by the Ministry of environment, water and forests. The only available data is what we can find on the internet, mostly reports or any other annual publications or articles. However, upon request, we might get some sets of data that could be used but, it might be the case of it being local or regional, rather than nationally.

The spatial resolution of any data is hardly tackled, not yet considered thus, difficult to make precise statements about biodiversity or forest resilience. Moreover, the cultural ecosystem services are not taken into account, which might be due to the fact that cultural values are difficult to quantify and often contain many different multidimensional aspects and require a lot of finances.

The main important aspect of data availability in the case of Romania is the consistency and reliability of it. As many experts consider, having various types of data done by multiple institutions (e.g. National Institute of Statistics provides a certain type of data coming from official reports but the NFI provides a systematic type of data that covers all of Romania which is considered forests). To this matter, various national and international bodies doesn't know what source is reliable thus they tend to either make a mean or choose whatever fits best (e.g. Eurostat uses NFI but in various research articles or reports, data from National Institute of statistics are preferred).

Recommendations to improve the database in the frame of DSS4ES (general or country-specific but please specify in your text):

- Get data that are important to solve certain issues, not data in general.
- The data accuracy should be given priority since garbage in = garbage out
- Collection methods could be enhanced to consider the socio-cultural function of the forests and extend objectivity but keeping the community wisdom associated with each country.



13. Country Report: Republic of Serbia

Author(s) of this report + institutional affiliation(s):

- Sonja Tarčak, BioSense Institute, University of Novi Sad, Serbia
- Ilija Đorđević, Institute of forestry, University of Belgrade, Serbia
- Miljana Marković, BioSense Institute, University of Novi Sad, Serbia

Date of final changes made in this document: 9th Sept. 2024

Please note that Table 1 is stored here: http://dx.doi.org/10.25673/1914118-9

Short conclusions on the documentation of the spatial data / data bases from your country for DSS4ES (please write a text here and refer to Table 1):

Search strategy

As a first step, a search strategy was considered. Two aspects were deemed important for more systematic search: 1) ecosystem services (ES) categories, and 2) institution. Within each ES category, groups of data were identified according to their suitability for use at different scales, i.e. from land cover to tree data. Another way of grouping considered was thematic (e.g. different types of forest vegetation data, biodiversity, soil etc.). After considering the groups of potential data, various information sources were considered: 1) public organisations responsible for forest resources (e.g. the ministry, forestry enterprises), 2) other public organisations whose activities are linked to forests (e.g. nature conservation agencies), 3) NGOs, 3) academic sector.

Data and sources

In total, 33 datasets were found for Serbia (21 for national level, and 12 for regional and provincial level). The majority of datasets are vector data (29 items, 88%), and 3 raster data (9%). For one dataset (distribution of endangered species and habitats in Serbia) the type was not identified. More than half of the data is linked to the forestry information system. The other part was mostly from nature conservation data bases. In many cases, the information on the scale was not found. One product was based on SPOT-5 (10 m resolution), and another one on Sentinel-2 (60 m resolution). The forestry data is updated every 10 years approx. Most of the other data are periodically updated, or are not updated. The oldest dataset dated from 1960, the soil profiles database (from the soil information system), which was periodically updated with new information until 2010. Most of the data is collected in the field, so the accuracy information was not provided.

Serbia has recently entered into the process of building the infrastructure for geospatial data, which should serve for easier communication and data sharing between different sectors and organisations at local, regional and state level, as well as for improved public informing. The process was supported through the EU project "INSPIRATION - Spatial Data Infrastructure in the Western Balkans" (2012-2013), in the frame of the EU INSPIRE Directive. The main organisation responsible for carrying it out (the national spatial data infrastructure) is the Republic Geodetic Authority. Therefore, the first step in screening of the available forest-related spatial data was to check the data available on the national geoportal (https://tmp.geosrbija.rs/en/). This was done by checking the metacatalogue for specific themes (e.g. land cover, habitats and biotopes, environmental monitoring etc.). In total, 11 products related to forests were found on this portal. Most of the data found is a generic type of data (e.g. forest vegetation types, protected areas etc.) shared from public sector organisations. The same data can be also found on geoportals of public sector organisations, mainly public forestry enterprises. The products from public forestry enterprises were also inserted in the table, because the manner of the data representation differs (e.g. only the distribution of forest protected areas is provided by forestry enterprises, while on the national geoportal all protected areas are shown, including non-forest). In total, 11 map products were found on geoportals of public forestry enterprises. The data usage is restricted (data cannot be freely downloaded), and it is not clear in which way it is restricted (is it fully locked for use, or it has to be paid or something else).

Further search was done through the official web pages of public organisations. The forestry sector provides most of the information related to forests as it would be expected. The Ministry of Agriculture, Forestry and Water Management is responsible for the forestry information system (centralised spatial forestry database). The database itself is not freely accessible, but the information on the types of data stored in it can be found in the official documents available online. The database contains several groups of data that are collected depending on the purpose. E.g., one such group of data is from the national forest inventory (NFI). Another group of data relates to forest management planning, and so on. The database is



supplied with information from public forestry enterprises or others managing forests across Serbia. So, it is representative for the national level. It is possible that some data groups would be missing in our table, because they were not mentioned in the documents found online, and we do not have access to the database. The most important source of information for the national level is a recent national forest inventory (NFI). A full list of the NFI data was not typed in Table 1, but only a description of the groups of data contained (in the column 'description'). The same was done for the forest management data. A detailed list of forest-related data collected for the NFI is available in the online document for which the link was provided. Some of this data is available in an Excel file created for the NFI report by FAO. For forest management data, there is no such document for which the link could be provided. A key for data coding in the database (provided by the Ministry) helped in elucidating the types of data available in that database. The maps found on the geoportals of public forestry enterprises are probably based on the same data that is stored in the database.

As for the research products, the time was limited and only a quick search was done in order to identify research institutions delivering these types of products or owning potentially useful databases. In this case, we referred to a research publication that mentions a database (i.e. a product was based on a database). Not many were found, but more comprehensive search would be needed. Similarly, in the case of NGOs (e.g. birds monitoring society), we know that such organisations are regularly collecting data, but we did not find that information online.

Filling the table

For most data from the national sources, we were not sure if there is any official name for the data. So, we wrote a name that indicates the purpose of the data (e.g. forest management data, nature conservation data). In the case of the central forestry database, we referred to groups of data as being products (e.g. NFI, forest management data, forest health data). The database serves as a basis for creation of different types of maps. As several maps based on these data were found (the geoportals of public forestry enterprises), we entered them in the table as individual products, indicating the relation to the database (in the column 'Sensor or data base'), and for the 'data name' we used the name that indicates the purpose of the data (e.g. forest management data).

Some data, as in the NFI case, are based on a systematic sample in the form of clusters distributed in a grid. For that case, we were not sure what to choose as a spatial resolution (e.g. the level of a sample plot or of a grid square), so we provided all sizes - for a grid square, cluster and sample plots. Also, the size of a sampling grid may vary depending on the type of data (e.g. in the NFI, for LULUC data 1x1km, while for the forest plots a 4x4km grid is used). This was noted in the column on spatial resolution.

In the column 'Frequency of data acquisition', we were not sure how to insert information on data types as e.g. protected areas or forest management boundaries. We entered 'periodical' only to indicate that those data are prone to changes, but which do not happen that often. In the column 'Year', only for PA, it was indicated that the years of PA establishment vary.

In the case of the column 'Description / classes of land use / forest', if the data related to forest types, only the number of classes was entered. We felt that writing in all the possible classes was not feasible and not very useful, because these are defined within the national frame. This also accounts for PA categories which are not equal to the IUCN categorisation. In the column 'Used land use / forest definition', we indicated that the national definition is used, or something else. Moreover, there are different classifications of forest types and this was also noted on which classification forest types are based. FAO forest definition would apply for all forest-related data as underlying definition.

Data gaps / data problems especially for which categories, spatial levels, time spans, ecosystem services, etc. from your country (please write a text here and refer to Table 1): The forestry information system collects data that can be related to all ecosystem services categories (provision, regulation, cultural). The amount of data stored and its quality is not fully visible though, mainly if considering forest management data, which is of higher importance at lower spatial levels. The amount of information stored in the database has been increasing in terms of aspects that were not considered in the past (e.g. biodiversity related data), but the amount of data related to such new aspects and the time span covered is questionable. The data is updated every 10 years, and the time of update varies across forest management units, so the information covered may not be the same for all forests. This is something that could be checked, since the period covered by management plans can be checked. The update frequency (10 years) could be a limitation for some ES cases. Also, the longest period for the availability of spatial data is probably up to 20 years, with the quality increasing over the time. Therefore, the database could be limited with respect to some ES categories or sub-categories, as for example NTFPs, habitat, climate regulation or some other. Some of these aspects could be covered through other information sources, e.g. nature conservation organisations, but from these sources it was more difficult to screen what is available. The most accentuated/visible data is on protected areas distribution and categories. The national ecological network that involves sites of conservation importance is not available online. All of the data found is mainly fieldwork data, which raises its accuracy, but the coverage could be limited. Limitations are also expected when



it comes to some ES categories (e.g. regulating), as data harder to measure may be necessitated, which is not covered by data bases of public organisations. That kind of data is expected to be found in the academic sector, but our search gave only few results. Products based on remote sensing data are much less represented.

Recommendations to improve the data base in the frame of DSS4ES (general or country-specific but please specify in your

text): Currently, the main limitation in Serbian case is the data accessibility. Even though this should be public data (state-owned forests), it is not clear what data and under what conditions they can be used. Also, because the data itself is not visible, it is difficult to judge the quality and hard to identify potential gaps. We can only assume that many ES categories could be covered, given the amount of information collected for forests in Serbia. Considering that, we would also expect to find more products in the form of different maps, so this is something that could be improved. Inclusion of remote sensing data in creation of such products is recommended, as it offers more opportunities. So far, the use of this type of data is poorly represented.



14. Country Report: Slovakia

Author(s) of this report + institutional affiliation(s):

- Martina Štěrbová, National Forest Centre, T. G. Masaryka 2175/22, 960 01 Zvolen, Slovakia
- Yvonne Brodrechtová, Ján Tuček, Róbert Sedmák, Technical University of Zvolen, Faculty of Forestry, T. G. Masaryka 24, 960 01 Zvolen, Slovakia

Date of final changes made in this document: 10th Sept. 2024

Please note that Table 1 is stored here: http://dx.doi.org/10.25673/1914118-9

Short conclusions on the documentation of the spatial data / data bases from your country for DSS4ES (please write a text here and refer to Table 1):

The main source of information about forests is the Forestry Information System (**see Table 1, No. 1.1 and 1.2**), which is operated on the basis of Act on Forests no. 326/2005 Coll. Based on § 38 and §45 of this act, its administrator is the National Forestry Center located in Zvolen Slovakia. The sources of forestry information system are following:

- forest management plans: data concerning (1) description of stands, (2) management actions plan, (3) state of forests (complex assessment), (4) area table, and (5) forestry maps,
- forest management evidence: data concerning economic measures taken in stands (e.g., logging, afforestation, planting measures, education) (the evidence is maintained the state forest administration),
- registers of forest land according to forest managers and professional forest managers (the register is maintained by the state forest administration),
- registers of forest managers, professional forest managers, forest guards, cups, register of qualified persons for
 activities with forest reproductive material (the register is maintained by the state forest administration and Ministry of
 Agriculture and Rural Development of the Slovak Republic),
- statistical surveys in the field of forestry, hunting and primary wood processing.

The information on forestry, hunting and wood processors for individual years is available via application: Information bank of data on forestry, wood processors and hunting (**Table 1, No. 2**) (application maintained by the National Forest Centre Zvolen). It is one of the important sources for Report on Forest Management in Slovak Republic (basic document on state of forests, timber trade among others), available online by the Ministry of Agriculture and Rural Development of the Slovak Republic (**Table 1, No. 2**). Due to ongoing climate change and its impacts, an information visualizing actual and historical satellite compositions of Slovak territory started to be offered online in order to allow users, for instance to monitor forest stands (**Table 1, No. 3**) (web side maintained by the National Forest Centre Zvolen). Another source of information on forests in Slovakia carried out by the National Forest Centre in Zvolen is National Forest Inventory (NFI) from 2005-2006 and from 2015-2016 (**see Table 1, No. 4**).

Geoportal web maintained by Geodetic and Cartographic Institute Bratislava provides reference spatial data, spatial data services and information about spatial reference data according to acts no. 215/1995 Coll. and no. 168/1995 Coll. in the following areas: Cadastre of Real Estate (Table 1, No. 5), Geodetic Control, Basic Data Base for the Geographic Information System ZB*GIS*[®] (Table 1, No. 6) and State Map Series (Table 1, No. 7, 8, 9). The main source of forestry related information is Cadastre of Real Estate (see Table 1, No. 5), which is operated according to the National Council of the Slovak Republic Act on Geodesy and Cartography no. 215/1995 Coll. and Act on Real Estate Cadastre and Registering of Ownership and Other Rights to Real Estates no. 162/1995 Coll. (Cadastral Act). Cadastral documentation is kept in paper or electronic form. Basic data base for the geographic information system (ZB*GIS*[®]) (see Table 1, No 6) is part of the Information System of Geodesy, Cartography and Cadastre, which has been created and maintained by the Geodesy Cartography and Cadastre Authority of the Slovak Republic under the Act on Geodesy and Cartography No. 215/1995 Coll. Scope of data on features managed within ZB*GIS*[®] is specified by Feature Catalogue (KTO ZBGIS[®]). Visualization of ZBGIS[®] data through map compositions is available via MAPKA application. A new product - ZBGIS[®] Raster is available to public since 2018. Downloading ZBGIS[®] rasters is possible via the MAPKA application.

Conclusion: In total, 11 data sets were identified on national level for Slovakia. The majority of datasets are based on two large sources of information: Forestry Information System and Geodesy and Cartography and Cadastre Authority of the Slovak Republic. The data sets have mainly annual updates. However, FMP or NFI are updated every 10 years. Moreover, the data in Cadastre are updated monthly. The oldest source of data could be considers FMP. The bulk of datasets on forestry is restricted to public (mainly



primarily datasets in comparison to secondary). In contrast, information sourced in Cadastre Authority of the Slovak Republic is available to the public.

Data gaps / data problems especially for which categories, spatial levels, time spans, ecosystem services, etc. from your country (please write a text here and refer to Table 1):

- Generally, quality of data in Slovakia is high.
- Commonly, results from FMPs are used for national reporting due to the long history and to ensure continuity. Lately, also NFI results (e.g., deadwood, forests on non-forest land) have been used for reporting purposes at national and regional level. As a result, NFI data are used predominantly for scientific purposes. One of the reasons is that the results show high differences between statistics made from FMP and NFI, especially in relation to growing stock.

Recommendations to improve the data base in the frame of DSS4ES (general or country-specific but please specify in your text):

• Generally, data quality and accuracy is in the norm, however, there is always room for improvement (which usually depends on available financial resources and political will). Similarly to other countries, the usage of data could improve when data collection methods, data types among others would be in a comparable format (e.g., international reporting).



15. Country Report: Slovenia

Author(s) of this report + institutional affiliation(s): Andrej Bončina, University of Ljubljana, Biotechnical Faculty, Department of Forestry and renewable forest resources

Date of final changes made in this document: 5th Nov. 2024

Please note that Table 1 is stored here: http://dx.doi.org/10.25673/1914118-9

Short conclusions on the documentation of the spatial data / data bases from your country for DSS4ES (please write a text here and refer to Table 1):

There is a lot of dataset available on forests. Slovenia Forest Service is the main provider of data, followed by Slovenia Forest Institute and several public institutions responsible for phenomena in forest area (e.g. nature conservation, gravitational hazards, water streams, ownerships). Probably, creating lists and definitions of various spatial data for our Cost action is not a main objective or at least it should not be. Therefore, I mentioned only four main spatially explicit inventory units (i.e. a stand, permanent sampling plot, forest function area, compartment). Data from these units can be applied at different spatial scales, combined with other (non-forestry) sources of data, and applied for creating numerous different spatial units.

Data gaps / data problems especially for which categories, spatial levels, time spans, ecosystem services, etc. from your country (please write a text here and refer to Table 1):

Quality of data is improving. The challenge is, for instance, developing application for automatize stand mapping, improving methodology for mapping forest ecosystem services functions), integrating remote sensing techniques to improve data quality and increase control on forests and forest management. A transition to modern field (digital calipers, digital vertexes, drones, monoculars...) and office equipment (powerful computers, servers and software) should be implemented in combination with an upgraded spatial information system to provide support for the most demanding spatial analyses, planning and implementation of forest management with the main task of simplification, optimization and upgrade. For forest owners and other stakeholders, this will lead to a more efficient and streamlined service, enhanced by increased data availability, reduced bureaucracy, and quicker, clearer access to information regarding forest and forest management. The installation of the new application will provide forest owners and managers with enhanced insights into the history of forest development and management, along with tools that facilitate participatory decision-making.

Recommendations to improve the data base in the frame of DSS4ES (general or country-specific but please specify in your text):

No recommendation.



16. Country Report: Spain

Author(s) of this report + institutional affiliation(s): Fernando Pérez-Rodríguez, fora forest technologies SLL

Date of final changes made in this document: 20th Aug. 2024

Please note that Table 1 is stored here: http://dx.doi.org/10.25673/1914118-9

Short conclusions on the documentation of the spatial data / data bases from your country for DSS4ES (please write a text here and refer to Table 1):

Currently, there are too many data sources available (open access). Much of them was acquired by field measures, but there are many data sources resulted on simulated or correlated with remote sensing.

Data gaps / data problems especially for which categories, spatial levels, time spans, ecosystem services, etc. from your country (please write a text here and refer to Table 1):

The frequency of acquisition in many specific data like forest inventories could be not enough to get the reality of areas with quick growth like Eucalyptus sp. For example, a national forest inventory with 10 years' frequency is over the turn of final cut in Eucalyptus globulus in the north of Spain. However, the 6 days' frequency of Sentinel-2 could be used, but it has other issues like is not properly forest information, only multispectral, and all the products generated are correlations with field measurements with the problem of accuracy.

Recommendations to improve the data base in the frame of DSS4ES (general or country-specific but please specify in your text):

A big consideration to use the data when remote sensing is used in combination with national forest inventory is that the coordinates of the forest plots need to be revised.



17. Country Report: Sweden

Author(s) of this report + institutional affiliation(s): Jacob Parry (SLU), Ruben Valbuena (SLU)

Date of final changes made in this document: 16th Oct. 2024

Please note that Table 1 is stored here: http://dx.doi.org/10.25673/1914118-9

Short conclusions on the documentation of the spatial data / data bases from your country for DSS4ES (please write a text here and refer to Table 1):

National Forest Inventory data is publicly available in Sweden in the form of various forest variables. These are typically split on a regional basis, i.e., forest area for different species and age classes in different regions. It may be that a Site Index table and a map (the key input for Heureka DSS) is available, but this is unclear. NFI data is available in csv/numerical format. Raster maps are also available of key forest attributes. A detailed land cover map of Sweden has also been created showing land use and classes.

Data gaps / data problems especially for which categories, spatial levels, time spans, ecosystem services, etc. from your country (please write a text here and refer to Table 1):

- The Forest Base Maps does represent the given scanning date, meaning areas close to each other could differ in time.
- The Land cover data is based on a mixture of LIDAR data and satellite images, all coming from different years. But it's more updated regarding clear-cuts.
- The detected clear-cuts data should be used with caution. The clear-cut date gives a rough idea when it was clear-cut. The actual time interval could be within 1-2 years.

Recommendations to improve the data base in the frame of DSS4ES (general or country-specific but please specify in your text):

Some work has been done to develop a site index map of Sweden for different species: <u>https://www.mistradigitalforest.se/en/news/site-index-based-on-data-from-laser-scanning-provides-maps-with-great-potential/</u>. This is vital for input into DSS. SLU can do some work to track this down and see if it can be made available.



18. Country Report: Turkey / Türkiye

Author(s) of this report + institutional affiliation(s):

- Fatih SİVRİKAYA, Kastamonu University
- Alkan GÜNLÜ, Çankırı Karatekin University
- Derya Mumcu KÜÇÜKER, Karadeniz Technical University
- Sinan BULUT, Çankırı Karatekin University
- Zennure UÇAR, İzmir Katip Çelebi University
- Hasan AKSOY, Sinop University
- Enes CENGIZ, Sinop University
- Mehtap Koç, Istanbul University-Cerrahpasa
- SELIM BAYRAKTAR, Istanbul University-Cerrahpasa

Date of final changes made in this document: 11th Oct. 2024

Please note that Table 1 is stored here: http://dx.doi.org/10.25673/1914118-9

Short conclusions on the documentation of the spatial data/databases from your country for DSS4ES (please write a text here and refer to Table 1):

Currently, there are many data sources available (depending on permission). Many of them were obtained by field survey, but these traditional field surveys integrate with remote sensing data. This combined method is used for determining the ecosystem services. The data come from both ground measurements and remote sensing, processes with geographic information system.

Data gaps/data problems especially for which categories, spatial levels, time spans, ecosystem services, etc. from your country (please write a text here and refer to Table 1):

Forest cover type maps and ground survey data (all together forest inventory data) are obtained with 10-20 years' interval in Türkiye. The database maintained with GIS is managed by state forest service (GDF – OGM). Thus, permission is required for the use of all available data. On the other hand, Global world cover map with 10 m cell size can be used as another data source in determining the ecosystem services.

Problems:

- Site productivity data is purely dependent on dominant trees, not exactly on soil and geological characteristic.
- Forests inventory data may not be updated regularly depending on the technical persons and budged as well as forest administrational policy.

There is a notable lack of spatially detailed data at the regional and local levels, which can impede targeted interventions and localized assessments of ecosystem services. Even geological and soil maps at a 1:25,000 scale have only recently been completed, highlighting the significant need for local data. Furthermore, accessing higher-scale data often requires navigating extensive bureaucratic processes, which can delay data availability.

Data collection efforts often lack engagement with local communities and stakeholders. This can result in gaps in understanding local ecological knowledge and the socio-economic factors influencing land use decisions. Current data tends to focus more on forest cover and timber production, with insufficient attention given to biodiversity conservation and the social dimensions of ecosystem services. Integrating more diverse indicators, such as community well-being and cultural values, would provide a more holistic view of ecosystem service dynamics.

Recommendations to improve the database in the frame of DSS4ES (general or country-specific but please specify in your text):

Many valuable datasets currently lack digital access. Establishing a centralized online portal where all spatial data can be easily accessed and downloaded will facilitate broader usage by researchers, policymakers, and stakeholders. Expanding the database to include socio-economic data, land use change, and community-based forestry information will enrich the analysis of ecosystem services.

Data sources prepared for Türkiye by the General Directorate of Forestry provide information about forest ecosystem services, including sustainable wood production and other ecosystem services (recreation, protection and conservation (hydrology, soils, biodiversity, etc.). In this context, large coverage data particularly from other related disciplines is needed to accurately determine other ecosystem services (such as biodiversity conservation, recreation, ecotourism, soil conservation, water production, landscape appreciation, etc.).